**APPENDIX A** 

Photographs





**Photograph # 1**: View of well house – sample DW-1.



**Photograph # 2**: View of pump – sample DW-1.



	TRIAD PROJECT NO: 04-10-0323	Page 1 of 37	
	DATE: 12/05/2011		
CLIENT: West Virginia Department of Environmental Protection		Environmental Protection	
	PROJECT:		
	Prenter Road Hydrologic Evaluation		

Boone County, West Virginia



**Photograph # 3**: View of area from which samples DW-2, DW-3, and DW-4 were collected.



## **Photograph # 4**: View of well – sample DW-2.



	TRIAD PROJECT NO: 04-10-0323	Page 2 of 37	
	DATE: 12/05/2011		
	CLIENT: West Virginia Department of Environmental Protection		
PROJECT:			
	Prenter Road Hydrologic Evaluation		

Boone County, West Virginia



**Photograph # 5**: View of pump – sample DW-2.



**Photograph # 6**: View of septic area – sample DW-2.



TRIAD PROJECT NO: 04-10-0323	Page 3 of 37	
DATE: 12/05/2011		
CLIENT: West Virginia Department of Environmental Protection		

PROJECT:



**Photograph # 7**: View of residence served by DW-3.



**Photograph # 8**: View of an additional residence served by DW-3.



TRIAD PROJECT NO: 04-10-0323	Page 4 of 37	
DATE: 12/05/2011		
CLIENT: West Virginia Department of Environmental Protection		
PROJECT:		



**Photograph # 9**: View of pump house – sample DW-3.



**Photograph # 10**: First view of pump – sample DW-3.



 TRIAD PROJECT NO: 04-10-0323
 Page 5 of 37

 DATE: 12/05/2011
 CLIENT: West Virginia Department of Environmental Protection

PROJECT:



**Photograph # 11** Second view of pump – sample DW-3.



## **Photograph # 12**: View of residence served by DW-4.



TRIAD PROJECT NO: 04-10-0323	Page 6 of 37		
DATE: 12/05/2011			
CLIENT: West Virginia Department of Environmental Protection			

PROJECT:



**Photograph # 13**: View of pump house – sample DW-4.



**Photograph # 14**: View of septic area – sample DW-4.



DATE: 12/05/2011 CLIENT: West Virginia Department of Environmental Protection

Page 7 of 37

PROJECT:

Prenter Road Hydrologic Evaluation Boone County, West Virginia

TRIAD PROJECT NO: 04-10-0323



**Photograph # 15**: View of well – sample DW-5.



**Photograph # 16**: View of well house – sample DW-5.



TRIAD PROJECT NO: 04-10-0323	Page 8 of 37	
DATE: <b>12/05/2011</b>		
CLIENT: West Virginia Department of Environmental Protection		

PROJECT:



**Photograph # 17**: View of pump – sample DW-5.



**Photograph # 18**: View of well house – sample DW-6.



TRIAD PROJECT NO: 04-10-0323 DATE: 12/05/2011

0323 Page 9 of 37

CLIENT: West Virginia Department of Environmental Protection

PROJECT:



**Photograph # 19**: View of residence served by DW-7.



**Photograph # 20**: View of well head – sample DW-7.



	•	
	TRIAD PROJECT NO: 04-10-0323	Page 10 of 37
	DATE: 12/05/2011	
CLIENT: West Virginia Department of Environmental Protection		Environmental Protection
	PROJECT:	



**Photograph # 21**: View of residence served by DW-8.




**Photograph # 22**: View of well head – sample DW-8.



TRIAD PROJECT NO: 04-10-0323	Page 11 of 37	
DATE: 12/05/2011		
CLIENT: West Virginia Department of Environmental Protection		

PROJECT:



**Photograph # 23**: View of pump house – sample DW-8.



**Photograph # 24**: View of residence served by DW-9.



TRIAD PROJECT NO: 04-10-0323	Page 12 of 37	
DATE: 12/05/2011		
CLIENT: West Virginia Department of Environmental Protection		

PROJECT:



**Photograph # 25**: View of well head – sample DW-9.



**Photograph # 26**: View of residence served by DW-11.



 TRIAD PROJECT NO: 04-10-0323
 Page 13 of 37

 DATE: 12/05/2011
 CLIENT: West Virginia Department of Environmental Protection

PROJECT:



**Photograph # 27**: View of well house – sample DW-11.



## **Photograph # 28**: View of hose bib – sample DW-11.



TRIAD PROJECT NO: 04-10-0323	Page 14 of 37	
DATE: 12/05/2011		
CLIENT: West Virginia Department of Environmental Protection		
PROJECT:		



**Photograph # 29**: View of well house – sample DW-12.



**Photograph # 30**: View of well casing – sample DW-12.



•		
TRIAD PROJECT NO: 04-10-0323	Page 15 of 37	
DATE: 12/05/2011		
CLIENT: West Virginia Department of Environmental Protection		
PROJECT:		



**Photograph # 31**: View of residence served by DW-13.



**Photograph # 32**: View of well house – sample DW-13.



DATE: 12/05/2011 CLIENT: West Virginia Department of Environmental Protection

Page 16 of 37

PROJECT:

Prenter Road Hydrologic Evaluation Boone County, West Virginia

TRIAD PROJECT NO: 04-10-0323



**Photograph # 33**: View of residence served by DW-15.



**Photograph # 34**: View of well – sample DW-15.



	TRIAD PROJECT NO: 04-10-0323	Page 17 of 37
	DATE: <b>12/05/2011</b>	
CLIENT: West Virginia Department of Environmental Protection		Environmental Protection
	PROJECT:	



**Photograph # 35**: View of well interior – sample DW-15.



**Photograph # 36**: View of well house – sample DW-15.



TRIAD PROJECT NO: 04-10-0323	Page 18 of 37	
DATE: 12/05/2011		
CLIENT: West Virginia Department of Environmental Protection		



**Photograph # 37**: View of well house – sample DW-17.



**Photograph # 38**: View of hose bib – sample DW-17.



TRIAD PROJECT NO: 04-10-0323Page 19 of 37DATE: 12/05/2011CLIENT: West Virginia Department of Environmental Protection

PROJECT:



**Photograph # 39**: View of residence served by DW-18.



**Photograph # 40**: View of pump house – sample DW-18.



DATE: 12/05/2011 CLIENT: West Virginia Department of Environmental Protection

Page 20 of 37

PROJECT:

Prenter Road Hydrologic Evaluation Boone County, West Virginia

TRIAD PROJECT NO: 04-10-0323



**Photograph # 41**: View of pump – sample DW-18.



**Photograph # 42**: View of hose bib – sample DW-18.



TRIAD PROJECT NO: 04-10-0323	Page 21 of 37
DATE: 12/05/2011	
CLIENT: West Virginia Department of Environmental Protection	

PROJECT:



**Photograph # 43**: View of septic area – sample DW-18.



**Photograph # 44**: View of well house – sample DW-19.



TRIAD PROJECT NO: 04-10-0323	Page 22 of 37
DATE: 12/05/2011	
CLIENT: West Virginia Department of Environmental Protection	
OLIENT. West Virginia Department of L	




**Photograph # 45**: Residential area served by DW-20.



**Photograph # 46**: View of well house – sample DW-20.



TRIAD PROJECT NO: 04-10-0323	Page 23 of 37	
DATE: 12/05/2011		
CLIENT: West Virginia Department of Environmental Protection		
PROJECT:		



**Photograph # 47**: View of septic area – sample DW-20.



**Photograph # 48**: View of residence served by DW-22.



 TRIAD PROJECT NO:
 04-10-0323
 Page 24 of 37

 DATE:
 12/05/2011

 CLIENT:
 West Virginia Department of Environmental Protection

PROJECT:



**Photograph # 49**: View of well – sample DW-22.



**Photograph # 50**: View of residence served by DW-23.



DATE: 12/05/2011 CLIENT: West Virginia Department of Environmental Protection

Page 25 of 37

PROJECT:

Prenter Road Hydrologic Evaluation Boone County, West Virginia

TRIAD PROJECT NO: 04-10-0323



**Photograph # 51**: View of pump house – sample DW-23.




**Photograph # 52**: View of pump– sample DW-23.



	TRIAD PROJECT NO: 04-10-0323	Page 26 of 37
DATE: 12/05/2011		
CLIENT: West Virginia Department of Environmental Protection		
PROJECT:		
	Prenter Road Hydrologic Evaluation	

Boone County, West Virginia



**Photograph # 53**: View of residence served by DW-25.



**Photograph # 54**: View of well head – sample DW-25.



TRIAD PROJECT NO:04-10-0323Page 27 of 37DATE:12/05/2011CLIENT:West Virginia Department of Environmental Protection

PROJECT:



Photograph # 55: View of residence served by DW-26.



Photograph # 56: View of pump – sample DW-26.



TRIAD PROJECT NO: 04-10-0323	Page 28 of 37
DATE: <b>12/05/2011</b>	
CLIENT: West Virginia Department of Environmental Protection	

PROJECT:

Prenter Road Hydrologic Evaluation Boone County, West Virginia



**Photograph # 57**: View of community center served by DW-27.



**Photograph # 58**: View of faucet from which sample DW-27 was collected.



TRIAD PROJECT NO: 04-10-0323	Page 29 of 37
DATE: 12/05/2011	
CLIENT: West Virginia Department of E	Environmental Protection
PROJECT:	



**Photograph # 59**: View of residence served by DW-28.



**Photograph # 60**: View of well – sample DW-28.



	•	
	TRIAD PROJECT NO: 04-10-0323	Page 30 of 37
DATE: 12/05/2011		
	CLIENT: West Virginia Department of Environmental Protection	
	PROJECT:	



**Photograph # 61**: View of residence served by DW-29.



## **Photograph # 62**: View of hose bib – sample DW-29.



TRIAD PROJECT NO: 04-10-0323	Page 31 of 37	
DATE: 12/05/2011		
CLIENT: West Virginia Department of Environmental Protection		



**Photograph # 63**: View of pump – sample DW-29.



**Photograph # 64**: View of residence served by DW-30.



TRIAD PROJECT NO: 04-10-0323	Page 32 of 37	
DATE: <b>12/05/2011</b>		
CLIENT: West Virginia Department of Environmental Protection		
PROJECT:		



Photograph # 65: View of pump – sample DW-30.



Photograph # 66: View of residence served by DW-31.



TRIAD PROJECT NO: 04-10-0323	Page 33 of 37
DATE: 12/05/2011	
CLIENT: West Virginia Department of Environmental Protection	

PROJECT:

Prenter Road Hydrologic Evaluation Boone County, West Virginia



**Photograph # 67**: View of well house – sample DW-31.



**Photograph # 68**: View of hose bib – sample DW-31.



TRIAD PROJECT NO: 04-10-0323	Page 34 of 37	
DATE: 12/05/2011		
CLIENT: West Virginia Department of Environmental Protection		
PROJECT:		



**Photograph # 69**: View of pump – sample DW-31.



**Photograph # 70**: View of residence served by DW-32.



DATE: 12/05/2011 CLIENT: West Virginia Department of Environmental Protection

Page 35 of 37

PROJECT:

Prenter Road Hydrologic Evaluation Boone County, West Virginia

TRIAD PROJECT NO: 04-10-0323



**Photograph # 71**: View of location of well head – sample DW-32.



**Photograph # 72**: View of residence served by DW-33.



 TRIAD PROJECT NO: 04-10-0323
 Page 36 of 37

 DATE: 12/05/2011
 CLIENT: West Virginia Department of Environmental Protection

PROJECT:



**Photograph # 73**: View of pump – sample DW-30.



TRIAD PROJECT NO: 04-10-0323

Page 37 of 37

CLIENT: West Virginia Department of Environmental Protection

PROJECT:

DATE: 12/05/2011



**Photograph # 1**: View of approximate location of SW-1.



**Photograph # 2**: View of approximate location of sample SW-2.



TRIAD PROJECT NO: 04-10-0323	Page 1 of 16
DATE: 12/05/2011	
CLIENT: West Virginia Department of En	vironmental Protection

PROJECT:



**Photograph # 3**: View of approximate location of sample SW-3.



**Photograph # 4**: View of approximate location of sample SW-5.



	TRIAD PROJECT NO: 04-10-0323	Page 2 of 16
	DATE: 12/05/2011	
CLIENT: West Virginia Department of Environmental Protection		

PROJECT:



**Photograph # 5**: View of approximate location of sample SW-6.



**Photograph # 6**: View of burning and debris area near SW-6.



 TRIAD PROJECT NO: 04-10-0323
 Page 3 of 16

 DATE: 12/05/2011
 CLIENT: West Virginia Department of Environmental Protection

 PROJECT:
 PROJECT:




**Photograph # 7**: View of drums downstream of SW-6.



**Photograph # 8**: View of approximate location of sample SW-7.



	TRIAD PROJECT NO: 04-10-0323	Page 4 of 16
DATE: 12/05/2011		
	CLIENT: West Virginia Department of Environmental Protection	
	PROJECT:	



**Photograph # 9**: View of exposed tank and residential area near SW-7.



**Photograph # 10**: View of approximate location of sample SW-8.



TRIAD PROJECT NO: 04-10-0323	Ī
DATE: 12/05/2011	

Page 5 of 16

CLIENT: West Virginia Department of Environmental Protection

PROJECT:



**Photograph # 11**: View of decant water area – sample DW-01.



### **Photograph # 12**: View of sample IW-01.



	TRIAD PROJECT NO: 04-10-0323	Page 6 of 16
	DATE: <b>12/05/2011</b>	
CLIENT: West Virginia Department of Environmental Protection		vironmental Protection
	PROJECT:	



**Photograph # 13**: View of sample IW-01.



# **Photograph # 14**: View of Lott's Fork Toe



TRIAD PROJECT NO: 04-10-0323	Page 7 of 16	
DATE: 12/05/2011		
CLIENT: West Virginia Department of Environmental Protection		

PROJECT:



**Photograph # 15**: View of Lott's Fork Toe a.



# **Photograph # 16**: View of Right Groin.



	TRIAD PROJECT NO: 04-10-0323	Page 8 of 16
	DATE: 12/05/2011	
CLIENT: West Virginia Department of Environmental Protection PROJECT:		vironmental Protection



**Photograph # 17**: View of Right Groin a.



# **Photograph # 18**: View of Outlet 20.



 TRIAD PROJECT NO: 04-10-0323
 Page 9 of 16

 DATE: 12/05/2011
 CLIENT: West Virginia Department of Environmental Protection

 PROJECT:
 PROJECT:



**Photograph # 19**: View of Outlet 20 a.



**Photograph # 20**: View of approximate location of sample MD-01.



TRIAD PROJECT NO:	04-10-0323
DATE: 12/05/2011	

Page 10 of 16

CLIENT: West Virginia Department of Environmental Protection

PROJECT:



**Photograph # 21**: View of area from which sample MD-02 was collected.



#### **Photograph # 22**: Second view of location of MD-02.



TRIAD PROJECT NO: 04-10-0323	Page 11 of 16
DATE: <b>12/05/2011</b>	
CLIENT: West Virginia Department of Environmental Protection	

PROJECT:



**Photograph # 23**: View of approximate location of sample MD-03.



**Photograph # 24**: View of approximate location of sample MD-04.



TRIAD PROJECT NO: 04-10-0323 DATE: 12/05/2011

Page 12 of 16

CLIENT: West Virginia Department of Environmental Protection

PROJECT:



**Photograph # 25**: View of treatment tank – MD-04.



**Photograph # 27**: View of approximate location of sample MD-05.



TRIAD PROJECT NO: 04-10-0	0323
DATE: 12/05/2011	

Page 13 of 16

CLIENT: West Virginia Department of Environmental Protection

PROJECT:



**Photograph # 28**: View of approximate location of sample MD-06.



# **Photograph # 29**: View of approximate location of sample MD-07.



TRIAD PROJECT NO:	04-10-0323
DATE: 12/05/2011	

Page 14 of 16

CLIENT: West Virginia Department of Environmental Protection

PROJECT:



**Photograph # 30**: View of seep near MD-07.



**Photograph # 31**: View of approximate location of sample VF-01.



TRIAD PROJECT NO:	04-10-0323
DATE: 12/05/2011	

Page 15 of 16

CLIENT: West Virginia Department of Environmental Protection

PROJECT:



**Photograph # 32**: View of approximate location of sample VF-02.



**Photograph # 33**: View of approximate location of sample SL-01.



TRIAD PROJECT NO:	04-10-0323
DATE: 12/05/2011	
	-

Page 16 of 16

CLIENT: West Virginia Department of Environmental Protection

PROJECT: