

west virginia department of environmental protection

Office of Oil and Gas 601 57th Street, S.E. Charleston, WV 25304 (304) 926-0450 fax: (304) 926-0452

Austin Caperton, Cabinet Secretary www.dep.wv.gov

Tuesday, June 12, 2018 WELL WORK PERMIT Horizontal 6A / New Drill

TUG HILL OPERATING, LLC 380 SOUTHPOINTE BOULEVARD, PLAZA II **SUITE 200** CANNONSBURG, PA 15317

Permit approval for WELLER 2HM Re: 47-051-02035-00-00

This well work permit is evidence of permission granted to perform the specified well work at the location described on the attached pages and located on the attached plat, subject to the provisions of Chapter 22 of the West Virginia Code of 1931, as amended, and all rules and regulations promulgated thereunder, and to any additional specific conditions and provisions outlined in the pages attached hereto. Notification shall be given by the operator to the Oil and Gas Inspector at least 24 hours prior to the construction of roads, locations, and/or pits for any permitted work. In addition, the well operator shall notify the same inspector 24 hours before any actual well work is commenced and prior to running and cementing casing. Spills or emergency discharges must be promptly reported by the operator to 1-800-642-3074 and to the Oil and Gas Inspector.

Please be advised that form WR-35, Well Operators Report of Well Work is to be submitted to this office within 90 days of completion of permitted well work, as should form WR-34 Discharge Monitoring Report within 30 days of discharge of pits, if applicable. Failure to abide by all statutory and regulatory provisions governing all duties and operations hereunder may result in suspension or revocation of this permit and, in addition, may result in civil and/or criminal penalties being imposed upon the operators.

Per 35 CSR 4-5.2.g this permit will expire in two (2) years from the issue date unless permitted well work is commenced. If there are any questions, please feel free to contact me at (304) 926-0450.

James A. Martin

Chief

Operator's Well Number: Farm Name: ULA F. NELSON

WELLER 2HM

U.S. WELL NUMBER: 47-051-02035-00-00

Horizontal 6A New Drill

Date Issued: 6/12/2018

API Number: 47 05/ 02035

PERMIT CONDITIONS

West Virginia Code § 22-6A-8(d) allows the Office of Oil and Gas to place specific conditions upon this permit. Permit conditions have the same effect as law. Failure to adhere to the specified permit conditions may result in enforcement action.

CONDITIONS

- 1. This proposed activity may require permit coverage from the United States Army Corps of Engineers (USACE). Through this permit, you are hereby being advised to consult with USACE regarding this proposed activity.
- 2. If the operator encounters an unanticipated void, or an anticipated void at an unanticipated depth, the operator shall notify the inspector within 24 hours. Modifications to the casing program may be necessary to comply with W. Va. Code § 22-6A-5a (12), which requires drilling to a minimum depth of thirty feet below the bottom of the void, and installing a minimum of twenty (20) feet of casing. Under no circumstance should the operator drill more than one hundred (100) feet below the bottom of the void or install less than twenty (20) feet of casing below the bottom of the void.
- 3. When compacting fills, each lift before compaction shall not be more than 12 inches in height, and the moisture content of the fill material shall be within limits as determined by the Standard Proctor Density test of the actual soils used in specific engineered fill, ASTM D698, Standard Test Method for Laboratory Compaction Characteristics of Soil Using Standard Effort, to achieve 95 % compaction of the optimum density. Each lift shall be tested for compaction, with a minimum of two tests per lift per acre of fill. All test results shall be maintained on site and available for review.
- 4. Operator shall install signage per § 22-6A-8g (6) (B) at all source water locations included in their approved water management plan within 24 hours of water management plan activation.
- 5. Oil and gas water supply wells will be registered with the Office of Oil and Gas and all such wells will be constructed and plugged in accordance with the standards of the Bureau for Public Health set forth in its Legislative rule entitled Water Well Regulations, 64 C.S.R. 19. Operator is to contact the Bureau of Public Health regarding permit requirements. In lieu of plugging, the operator may transfer the well to the surface owner upon agreement of the parties. All drinking water wells within fifteen hundred feet of the water supply well shall be flow tested by the operator upon request of the drinking well owner prior to operating the water supply well.
- 6. Pursuant to the requirements pertaining to the sampling of domestic water supply wells/springs the operator shall, no later than thirty (30) days after receipt of analytical data provide a written copy to the Chief and any of the users who may have requested such analyses.
- 7. 24 hours prior to the initiation of the completion process the operator shall notify the Chief or his designee.
- 8. During the completion process the operator shall monitor annular pressures and report any anomaly noticed to the chief or his designee immediately.
- 9. If any explosion or other accident causing loss of life or serious personal injury occurs in or about a well or well work on a well, the well operator or its contractor shall give notice, stating the particulars of the explosion or accident, to the oil and gas inspector and the Chief, within 24 hours of said accident.
- 10. During the casing and cementing process, in the event cement does not return to the surface, the oil and gas inspector shall be notified within 24 hours.

API Number: 47 05/ 62035

PERMIT CONDITIONS

11. The operator shall provide to the Office of Oil and Gas the dates of each of the following within 30 days of their occurrence: completion of construction of the well pad, commencement of drilling, cessation of drilling, completion of any other permitted well work, and completion of the well. Such notice shall be provided by sending an email to DEPOOGNotify@wv.gov.

API NO. 47-051	
OPERATOR WELL NO.	Weller 2HM
Well Pad Name: Lily	

STATE OF WEST VIRGINIA DEPARTMENT OF ENVIRONMENTAL PROTECTION, OFFICE OF OIL AND GAS WELL WORK PERMIT APPLICATION

1) Well Operator: Tug H	ill Operating, LLC	494510851	Marshall	Franklin	New Martinsville
., went operator.	, , , , , , , , , , , , , , , , , , , ,	Operator ID	County	District	Quadrangle
2) Operator's Well Number	er: Weller 2HM	Well P	ad Name: Lily		
3) Farm Name/Surface Ov	vner: Ula F. Nelson	Public R	oad Access: R	oute 2/2	
4) Elevation, current groun	nd: 1273'	Elevation, propose	d post-construc	tion: 1273'	Ly
5) Well Type (a) Gas Other	X Oil	Un	derground Stor	age	
(b)If Gas	Shallow x	Deep			
	Horizontal x			02/	18/18
6) Existing Pad: Yes or No	Yes		_	0 36	
Proposed Target Forma Marcellus is the target form		AND DESCRIPTION OF THE PROPERTY OF A STREET, THE	•		pressure of 3800 psi.
8) Proposed Total Vertical	Depth: 6512'				
9) Formation at Total Vert	tical Depth: Onond	laga			
10) Proposed Total Measu	red Depth: 14,267	71			
11) Proposed Horizontal I	eg Length: 6,920'				
12) Approximate Fresh W	ater Strata Depths:	70', 871'			
13) Method to Determine	Fresh Water Depths:	Use shallow offset wells to determine de	sepest freshwater. Or determine us	sing predrill tests, testing while	e drilling or perrophysical evaluation of resistivity
14) Approximate Saltwate	er Depths: 1,740' /				
15) Approximate Coal Sea	am Depths: Sewickl	ey Coal - 778' and	Pittsburgh Co	oal - 866'	
16) Approximate Depth to	Possible Void (coal	mine, karst, other):	None		
17) Does Proposed well lo directly overlying or adjac			N	10 ×	
(a) If Yes, provide Mine	Info: Name:				
4.500.000.000.000.000.000.000.000.000.00	Depth:				
	Seam:				
	Owner:			RECEIVE Office of Oil a	nd Gas
				.00 17	

APR 17 2018

WV Department of Environmental Protection

WW-6B	
(04/15)	

API NO. 47-051 - 02035

OPERATOR WELL NO. Weller 2HM


Well Pad Name: Lily

18)

CASING AND TUBING PROGRAM

47 05 102035

TYPE	Size (in)	New or Used	Grade	Weight per ft. (lb/ft)	FOOTAGE: For Drilling (ft)	INTERVALS: Left in Well (ft)	CEMENT: Fill-up (Cu. Ft.)/CTS
Conductor	30"	NEW	BW	BW	100'	100'	216ft^3(CTS)
Fresh Water	13 3/8"	NEW	J55	54.5#	971'	971' /	966ft^3(CTS)
Coal	13 3/8"	NEW	J55	54.5#	971'	971'	966ft^3(CTS)
Intermediate	9 5/8"	NEW	J55	36#	2629'	2629'	872ft^3(CTS)
Production	5 1/2"	NEW	P110	20#	14,267'	14,267'	3652ft^3(CTS)
Tubing	2 3/8"	NEW	N80	4.7#	7,045'		
Liners							



ТҮРЕ	Size (in)	Wellbore Diameter (in)	Wall Thickness (in)	Burst Pressure (psi)	Anticipated Max. Internal Pressure (psi)	Cement Type	Cement Yield (cu. ft./k)
Conductor	30"	36"	1.0	2,333	1,866	CLASS A	1.2
Fresh Water	13 3/8"	17.5"	.33	2,740	2,192	SEE#24	1.2
Coal	13 3/8"	17.5"	.33	2,740	2,192	SEE #24	1.2
Intermediate	9 5/8"	12 1/4"	.352	3,520	2,816	SEE #24	1.19
Production	5 1/2"	8 7/8_8 3/4	.361	12,640	10,112	SEE #24	1.17/1.19
Tubing	2 3/8"		.19	11,200	8,960		
Liners							

PACKERS

Kind:	N/A		
Sizes:	N/A		
Depths Set:	N/A		

RECEIVED Office of Oil and Gas

APR 17 2018

WV Department of Environmental Protection Page 2 of 3

API NO. 47- 051 - (02035
OPERATOR WELL	NO. Weller 2HM
Well Pad Name:	Lily

de 3/28/8

19) Describe proposed well work, including the drilling and plugging back of any pilot hole:

Drill through the Marcellus tagging less than 100' from the top of the Onondata to get depths and log data. Plug back to proposed kick off point. Drill the horizontal section to planned and proposed TD. Run casing and cement to surface. Run Bond Log from app. 60 deg to surface. Make clean out run and stimulate.

20) Describe fracturing/stimulating methods in detail, including anticipated max pressure and max rate:

Well to be completed with approximately 17,300,000 lb. proppant and 267,471 barrels of water. Max rate = 80bpm; max psi = 9,000#.

- 21) Total Area to be disturbed, including roads, stockpile area, pits, etc., (acres): 11.08 acres
- 22) Area to be disturbed for well pad only, less access road (acres): 4.96 acres
- 23) Describe centralizer placement for each casing string:

Will run 3 centralizers on surface casing at equal distance. Intermediate will have 1 centralizer every other joint. Production casing will have one centralizer every other joint in lateral, one centralizer every joint through curve, one centralizer every other joint to surface.

24) Describe all cement additives associated with each cement type:

*See attachment

25) Proposed borehole conditioning procedures:

Will circulate a minimum of 3 hours at TD, short trip to curve, circulate bottoms up, check for flow, POOH.

RECEIVED Gas Office of Oil and Gas

*Note: Attach additional sheets as needed.

WV Department of Environmental Protection

Conductor, Coal and Fresh Water Casing Cement:

Premium NE-1 + 2% CaCl

- -Premium NE-1 Class A Portland API Spec
- -CaCl Calcium Chloride

Intermediate Casing:

Premium NE-1 + 2% bwoc CaC1₂ + 46.5% Fresh Water

- -Premium NE-1 Class A Portland API spec
- -CaCl₂ Calcium Chloride
- -Cello Flake Fluid Loss Preventer

Kick Off Plug:

Class H Cement + 1% CD-32 + .7% Sodium Metasilicate + .1% R-3 + .75 gal/100sk FP-13L + 38% Fresh Water

- -Class H Increased Compressive Strength Cement
- -Sodium Metasilicate Free Water Control; Early Strength Additive
- -R-3 Cement Retarder
- -FP-13L Anti-Foaming Agent
- -CaCl₂ Calcium Chloride
- -Cello Flake Fluid Loss Preventer

Production Casing Cement:

<u>Lead</u>: 50:50 (Poz:Premium NE-1) + .2% R-3 + .2% MPA-170 + .75 gal/100sk FP-13L

<u>Tail</u>: Premium NE-1 + .1% bwoc ASA-301 + 60lb/sk ASCA-1 + .35% bwoc BA-10A + .25% bwoc MPA-170, 44 lb sack + .5% bwoc R-3 + .75 gals/100sk FP-13L

- -Poz Fly Ash
- -Premium NE-1 Class A Portland API spec
- -R-3 Cement Retarder
- -MPA-170 Gelling Agent
- -FP-13L Anti-Foaming Agent
- -ASA-301 Free Water Control Agent
- -BA-10A Bonding Agent
- -ASCA-1 Solubility Additive

RECEIVED Office of Oil and Gas

APR 17 2018

WV Department of Environmental Protection

47 051 02035

Operator's Well No. Weller-2HM

Area of Review

Sources of information to Support 35CSR8 - 5.11: 9.3 et seq.

Description of process to identify potential pathways for well communication during hydraulic fracturing activities.

Data Sources Reviewed:

- 1. IHS Well Data service: Public nationwide data service that pulls directly from State agency Oil and Gas databases
- 2. Farm Maps
- 3. Topo Maps: Recent and older (contact WVGES)
- 4. Check with DPS

Contacted Devin Ducoeur 724-705-0444, <u>dducoeur@dpslandservices.com</u> DPS GIS (12/19/2016) to have him make maps of the wellbores with his information. DPS utilizes WVGES maps for their mapping seems it as the best publicly available. See attached map he provided.

Request maps for:

- 1. Wellbore with IHS All Wells Layer
- 2. Map with Farm lines overlain and any well spots identified on Farm Maps
- 3. More recent (1970s vintage) topos and older topos

Discussion with Phil Dinterman WVGES GIS Department (7/15/2016)

- WVGES has plotted every well spot they have access to and are aware of with that contains a
 coordinate. 30000, 70000, and 90000 series wells are available via the WVGES online map. Some
 locations aren't great due to vintage and manipulation of maps through time
- 30000 series any well drilled prior to 1929 APIs were not assigned to original wells
- 70000 series Well spots pulled from old Farm line maps that the WVGES has access to
- 90000 series Any sources that the WVGES has access that shows a well spot but has no additional supporting information. DEP does not have 90000 series on their maps.
- There can be duplication between wells in the 3 series
- Phil indicated that other Operators are providing a screenshot of the WVGES map with their
 planned well and using that for permits

 RECEIVED
 Oil and Gas

APR 17 2018

Wy Department of Pagardnofestal Protection

Permit well - Weller-2HM

Wells within 500' Buffer

Note: Well spots depicted on Area of Review map (page 3) are derived from State held coordinates. The spots may differ from those depicted on the Well Plat because the Plat locations represent actual field surveyed locations. Please refer to the Plat for surveyed well spots

API Number	Operator Name	Total Depth	Perforated Fms	Producing zones not perforated	Is this well "known or reasonably expected to penetrate a depth that could be within the range of Fracture propagation"? 1000' is max limit I would assign to wells that might be within in range of fracture propagation	Comments
4705101551	Tug Hill Operating	6508' TVD 12497' MD	Marcellus	Unknown	Yes, existing Marcellus producer. Proper casing and cement should prevent migration of fluids from new wellbore to existing wellbore	Producing Marcellus horizontal well. A field survey was conducted to locate this well and it was found producing at the location shown on the well plat.
4705101552	Tug Hill Operating	6508' TVD 12544' MD	Marcellus	Unknown	Yes, existing Marcellus producer. Proper casing and cement should prevent migration of fluids from new wellbore to existing wellbore	Producing Marcellus horizontal well. A field survey was conducted to locate this well and it was found producing at the location shown on the well plat.
4705101553	Tug Hill Operating	6503' TVD 12434' MD	Marcellus	Unknown	Yes, existing Marcellus producer. Proper casing and cement should prevent migration of fluids from new wellbore to existing wellbore	Producing Marcellus horizontal well. A field survey was conducted to locate this well and it was found producing at the location shown on the well plat.
	Tug Hill Operating	6512' TVD 12142' MD	Marcellus	Unknown	Yes, existing Marcellus producer. Proper casing and cement should prevent migration of fluids from new wellbore to existing wellbore	Producing Marcellus horizontal well. A field survey was conducted to locate this well and it was found producing at the location shown on the well plat.
4705100213	Elored Linigen	2894¹ TVD	Hampshire Group	Unknown	No, the well is not deep enough to be within the expected fracture propagation from a Marcellus stimulation. The well is plugged	Well was plugged on 7/20/1950. A field survey was conducted to locate this well and no evidence of this well was found.
4705100683	PPG Industries Incorporated	3661' TVD	Benson Sd	Unknown	No, the well is not deep enough to be within the expected fracture propagation from a Marcellus stimulation.	Dry hole completed 1981/12/01. A field survey was conducted to locate this well and no evidence of this well was found.

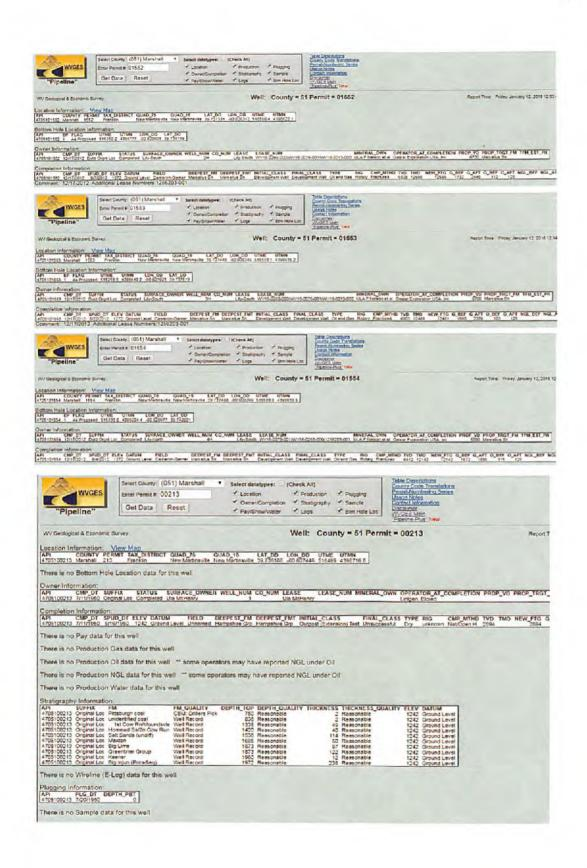
wvces "Pipeline"	Select County: [051] Marshall • Sheet Permit # 01551 Get Data: Reset	Select datelypee: (Check All) Location Features Owner Completion Strettpress Pays Throublance Logs.		Time Contractors Earth, and Internations Partition French Series Dates Bose Contest information Contest in	
Bottom Hole Location In	View Map SMIT TAX DISTRICT GUAD 78 GU ST Francisc Torn Managements like	UAD_15		51 Permit ≈ 6 1551	Report Time Priday, January 12, 2016 12.2
Completion Information API CMP DT 5 4705194551 121 F0012 5	NA DIGITLAS CONTINUE LIVES OF	DEEPEST FM DEEPEST FMT IN James Marchia Sh. Marchia Sh. Di	FASE NUM V. 16-0008-000W/16- ITIAL_CLASS FINA t-eldoment Well Deve		PRESTOR AT COMPETION PROP TO PROP TROST IN THAT STUPE AND TOUR TO PROP TROST IN THAT STUPE AND THE STUDENT OF THE STUDENT PROP TROST IN THAT STUPE AND THE STUDENT OF THE STUDENT PROPERTY AND THE STUDENT PROPERTY PROPERTY AND THE STUDENT PROPERTY PROPERTY AND THE STUDENT PROPERTY

Page 2 of 5

Office of Oil and Gas

APR 17 2018

WV Department of Environmental Protection



Office of Oil and Gas

APR 17 2018

WV Departmental Protection
Environmental Protection



30" Csg @ 100' MD / 100' TVD

13 3/8" Csg @ 971' MD / 971' TVD

9 5/8" Csg @ 2,629' MD / 2,600' TVD

Weller-2HM WELL NAME: STATE:

West Virginia county:

Marshall

DISTRICT: Franklin DF Elev: 1,273" 14.267

1,273

TH Latitude: 39.73733483 -80.80630143 TH Longitude: 39.71371958 BH Latitude: BH Longitude: -80.79548673

FORMATION TOPS					
Formation	Depth TVD				
Deepest Frash Water	871				
Sewickley Coal	778				
Pittsburgh Coal	866				
Big Ume	2013				
Weir	2369				
Berea	2553 2863 5857 6365				
Gardon					
Rhinestreet					
Geneseo/Burkett					
Tully	6388				
Hamilton	6417				
Marcellus	6473				
Landing Depth	6512				
Onendaga	6526				
Pilot Hole Depth	6626				

CASING SUMMARY								
Туре	Hole Size (in)	Esg Size (in)	Depth (MD)	Depth (TVD)	Weight (lb/ft)	Grade	Top of Cemen	
Conductor	36	30	100'	100'	BW	BW	Surface	
Surface	17.5	13 3/8	971'	971'	54.5	JS5	Surface	
Intermediate 1	12 1/4	95/8	2,529'	2,500*	36	155	Surface	
Production	87/8×83/4	5 1/2	14,267	6,633'	20	CYHP110	Surface	

	CEMENT SUMN	MARY		DRILLING DETAILS			
Sacks Class D				Fluid Type	Centralizer Notes		
Conductor	291	A	15.6	Air	None		
Surface	985	A	15.6	Air	3 Centralizers at equal distance		
Intermediate 1	856	A	15	Air	1 Centralizer every other jt		
Production	3,224	А	14.5	Air / SOBM	1 every other joint in lateral; 1 per joint in curve; every other jt to sfc		

KOP @ 6,545' ft MD 3/28/18

Pilot Hole

PH TD @ 6,626' TVD WV Department of Environmental Protection

Office Point @ 7,346' MD / 6,512' TVD of TO POINT = 100' below Onondaga Top and Gass APR 1 7 2018

Lateral TD @ 14,267' ft MD

6,633 ft TVD



4705 302035

Tug Hill Operating, LLC Casing and Cement Program

Weller-2HM

Casing

	String	Grade	Bit Size	Depth (Measured)	Cement Fill Up
Conductor	30"	BW	36"	100'	CTS
Surface	13 3/8"	J55	17 1/2"	971'	CTS
Intermediate	9 5/8"	J55	12 1/4"	2,629'	CTS
Production	5 1/2"	CYHP110	8 7/8 x 8 3/4	14,267	CTS

Cement

Conductor:	Premium NE-1 + 2% bwoc CaC12 + 46.5% Fresh Water – Conductor Cement mixed at 15.6 ppg, Y=1.2

Surface: Premium NE-1 + 2% bwoc CaC12 + 46.5% Fresh Water – Surface Cement mixed at 15.6 ppg, Y=1.2

Intermediate: Premium NE-1 + 1% bwoc CaC12 + 46.5% Fresh Water - Intermediate Cement mixed at 15.6 ppg, Y=1.19

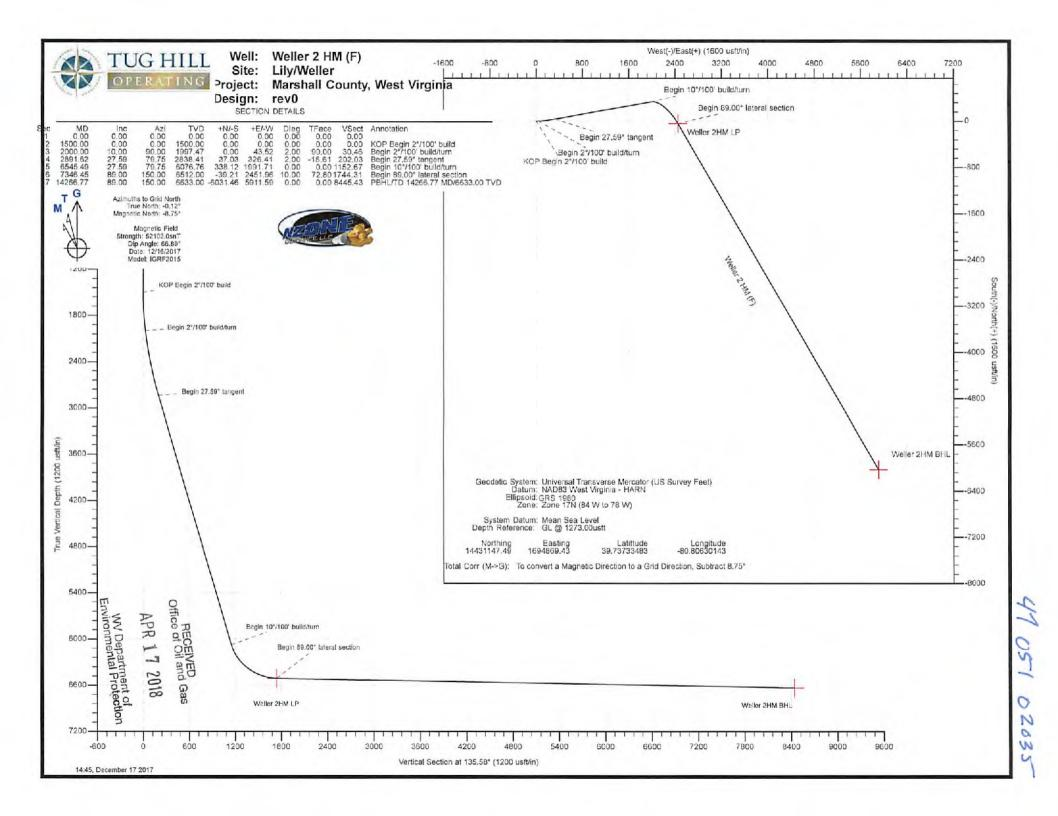
Kick Off Plug: Class H Cement + 1% CD-32 + .7% Sodium Metasilicate + .1% R-3 + .75 gal/100sk FP-13L - KOP Plug

50:50 Poz: Premium NE-1 + .1% bwoc ASA-301 + 60lb/sk ASCA-1 + .35% bwoc BA-10A + .25% bwoc MPA-Production: 170, 44 lb sack + .5% bwoc R-3 + .75 gals/100sk FP-13L - Production Cement mixed at 15.2ppg, Y = 1.19

Office of Oil and Gas

APR 17 2018

WV Department of Environmental Protection





Database: Company: Project:

DB Jul2216dt v14 Tug Hill Operating LLC Marshall County, West Virginia

Site Wall. Wellbore: Lilv/Weller Weller 2 HM (F) Original Hole

Local Co-ordinate Reference:

TVD Reference: MD Reference: North Reference:

Survey Calculation Method:

Well Weller 2 HM (F)

GL @ 1273.00usft GL @ 1273,00usft

Minimum Curvature

Design: Project

Marshall County, West Virginia

Map System:

Universal Transverse Mercator (US Survey Feet)

System Datum:

Mean Sea Level

Grid

Geo Datum: Map Zone:

NAD83 West Virginia - HARN

Zone 17N (84 W to 78 W)

Lily/Weller Site

Site Position: From:

Lat/Long

Northing: Easting:

14,431,189.55 usft 1,694,826.67 usft

Latituda Longitude:

39.73745061 -80.80645320

Position Uncertainty:

0.00 usft

Slot Radius:

13-3/16 "

Grid Convergence:

0.12

Well Well Position Weller 2 HM (F)

+N/-S

+E/-W

rev0

0.00 usft 0.00 usft Northing: Easting:

12/16/2017

14,431,147.49 usft 1,694,869.42 usft Latitude: Longitude:

39,73733483 -80.80630143

Position Uncertainty

0.00 usft

IGRF2015

Wellhead Elevation:

Ground Level:

1,273.00 usft

Wellbore

Original Hole

Model Name Magnetics

Sample Date

Declination (°)

Dip Angle (°)

Field Strength (nT)

52,102,04031965

Design

Audit Notes:

Version: Vertical Section: Phase:

PLAN

Tie On Depth: +E/-W

-8.62

0.00

66.89

Depth From (TVD) (usft) 0.00

+N/-S (usft) 0.00

(usft) 0.00

Direction (°) 135.58

Plan Survey Tool Program

12/17/2017 Date

Vertical

6,633.00

-6,031.46

Depth From (usft)

0.00

Depth To

89.00

(usft) Survey (Wellbore) 14,265.93 rev0 (Original Hole) Tool Name

Dogleg

Rate

(°/100usft)

0.00

0.00

2.00

2.00

0.00

10.00

0.00

Remarks

Build

Rate

(°/100usft)

0.00

0.00

2.00

1.97

0.00

7.67

0.00

Turn

Rate

(°/100usft)

0.00

0.00

0.00

-1.15

0.00

MWD MWD - Standard

Plan Sections Measured Depth (usft)

+N/-S Depth +F/-W Inclination Azimuth (°) (°) (usft) (usft) (usft) 0.00 0.00 0.00 0.00 0.00 0.00 1,500.00 0.00 0.00 1,500.00 0.00 0.00 2,000.00 10.00 90.00 0.00 43.52 1,997.47 2,891,62 27.59 79.75 2,838.41 37.03 326.41 6,545.49 27.59 79.75 6,076.76 338,12 1,991.71 7.346.45 89.00 150.00 6,512.00 -39.21 2,451.96

150.00

APR 17 2018

TFO

(°)

0.00

0.00

90.00

-15.61

0.00 8.74ECEIVE12.80 Weller 2HM LP Offices of Oil and Gas Weller 2HM BHL

Target

14,266.77

5,911.59



Database: Company: Project: DB_Jul2216dt_v14 Tug Hill Operating LLC Marshall County, West Virginia

Site: Lily/Weller
Well: Weller 2 HM (F)
Wellbore: Original Hole
Design: rev0

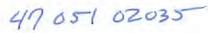
Local Co-ordinate Reference:

TVD Reference: MD Reference: North Reference: Survey Calculation Method: Well Weller 2 HM (F) GL @ 1273.00usft GL @ 1273.00usft Grid

Minimum Curvature

Planned Survey									
			apole by			- Arm			
Measured Depth	Inclination	Azimuth	Vertical Depth (usft)	+N/-S	+E/-W	Map Northing (usft)	Map Easting (usft)		
(usft)	(°)	(°)	(usit)	(usft)	(usft)	(usit)	(usit)	Latitude	Longitude
0.00	0.00	0.00	0.00	0.00	0.00	14,431,147.49	1,694,869.42	39.73733483	-80,806301
100,00	0.00	0.00	100.00	0.00	0.00	14,431,147.49	1,694,869.42	39,73733483	-80,806301
200.00	0.00	0.00	200.00	0.00	0.00	14,431,147.49	1,694,869.42	39,73733483	-80.806301
300.00	0.00	0.00	300.00	0.00	0.00	14,431,147.49	1,694,869.42	39.73733483	-80,806301
400.00	0.00	0.00	400.00	0.00	0.00	14,431,147.49	1,694,869.42	39,73733483	-80.806301
500,00	0.00	0.00	500.00	0.00	0.00	14,431,147.49	1,694,869.42	39.73733483	-80,806301
600.00	0.00	0.00	600.00	0.00	0.00	14,431,147.49	1,694,869.42	39.73733483	-80,80630
700.00	0.00	0.00	700.00	0.00	0.00	14,431,147.49	1,694,869.42	39.73733483	-80,806301
800.00	0.00	0.00	800.00	0.00	0.00	14,431,147.49	1,694,869.42	39.73733483	-80.806301
900.00	0.00	0.00	900.00	0.00	0.00	14,431,147.49	1,694,869.42	39.73733483	-80.806301
1,000.00	0.00	0.00	1,000.00	0.00	0.00	14,431,147.49	1,694,869.42	39.73733483	-80.806301
1,100.00	0.00	0.00	1,100.00	0.00	0.00	14,431,147.49	1,694,869.42	39.73733483	-80.806301
1,200.00	0.00	0.00	1,200.00	0.00	0.00	14,431,147.49	1,694,869.42	39.73733483	-80.806301
1,300.00	0.00	0.00	1,300.00	0.00	0.00	14,431,147.49	1,694,869.42	39.73733483	-80.806301
1,400.00	0.00	0.00	1,400.00	0.00	0.00	14,431,147.49	1,694,869.42	39.73733483	-80,806301
1,500.00	0.00	0.00	1,500.00	0.00	0.00	14,431,147.49	1,694,869.42	39,73733483	-80.806301
KOP Beg	in 2°/100' bul	ld							
1,600.00	2.00	90.00	1,599.98	0.00	1.75	14,431,147.49	1,694,871.17	39.73733482	-80.806295
1,700.00	4.00	90.00	1,699.84	0.00	6.98	14,431,147.49	1,694,876.40	39.73733479	-80.806276
1,800.00	6.00	90.00	1,799.45	0.00	15.69	14,431,147.49	1,694,885.12	39.73733474	-80.806245
1,900.00	8.00	90.00	1,898.70	0.00	27.88	14,431,147.49	1,694,897.30	39.73733467	-80.806202
2,000,00	10.00	90.00	1,997.47	0.00	43,52	14,431,147.49	1,694,912.95	39.73733457	-80,806146
Begin 2°	/100' build/tur	n							
2,100.00	11.94	87.40	2.095.63	0.47	62.54	14,431,147.96	1,694,931.96	39.73733575	-80.806078
2,200.00	13.89	85.52	2,193.10	1.88	84.84	14,431,149.37	1,694,954.27	39.73733948	-80.805999
2,300.00	15.86	84.09	2,289.74	4.22	110.41	14,431,151.71	1,694,979,83	39.73734577	-80.805908
2,400.00	17.83	82,98	2,385.45	7.50	139.20	14,431,154.99	1,695,008.63	39.73735461	-80,805806
2,500.00	19.81	82.08	2,480.09	11,71	171.19	14,431,159.20	1,695,040.61	39,73736598	-80.805692
2,600.00	21.80	81.33	2,573.57	16.84	206.33	14,431,164.33	1,695,075.75	39.73737987	-80,805567
2,700.00	23.78	80.71	2,665.76	22.90	244,58	14,431,170,39	1,695,114.01	39.73739626	-80.805431
2,800.00	25.77	80.18	2,756.55	29.86	285.90	14,431,177.35	1,695,155.33	39.73741514	-80,805284
2,891,62	27,59	79.75	2,838.41	37.03	326.41	14,431,184,52	1,695,195.83	39,73743460	-80,805140
	.59° tangent		6196/2017			1.000.000.00000000000000000000000000000	345554 (53155)		
2,900.00	27.59	79.75	2.845.84	37.73	330,23	14,431,185,21	1,695,199.65	39.73743647	-80,805126
3,000.00	27.59	79.75	2,934.47	45.97	375.80	14,431,193.45	1,695,245.23	39.73745883	-80.804964
3,100.00	27.59	79.75	3,023,10	54.21	421,38	14,431,201,69	1,695,290.81	39.73748118	-80,804802
3,200.00	27.59	79.75	3,111.72	62.45	466.96	14,431,209.93	1,695,336.38	39.73750354	-80.804639
3,300.00	27.59	79.75	3,200,35	70.69	512.53	14,431,218,17	1,695,381.96	39,73752590	-80.804477
3,400.00	27.59	79.75	3,288.98	78.93	558.11	14,431,226.41	1,695,427.53	39.73754826	-80,804315
3,500.00	27.59	79.75	3,377.61	87.17	603.69	14,431,234.65	1,695,473.11	39,73757061	-80,804153
3,600.00	27.59	79.75	3,466.24	95.41	649.26	14,431,242.89	1,695,518.69	39.73759297	-80.803991
3,700.00	27.59	79.75	3,554.86	103.65	694.84	14,431,251.13	1,695,564.26	39.73761532	-80.803828
3,800.00	27.59	79.75	3,643.49	111.89	740.42	14,431,259.37	1,695,609.84	39.73763768	-80.803666
3,900.00	27.59	79.75	3,732.12	120.13	785.99	14,431,267.61	1,695,655.42	39.73766003	-80.803504
4,000.00	27.59	79.75	3,820.75	128.37	831.57	14,431,275.85	1,695,700.99	39.73768239	-80.803342
4,100.00	27.59	79.75	3,909.37	136.61	877.14	14,431,284.09	1,695,746.57	39.73770475	-80.803180
4,200.00	27.59	79.75	3,998.00	144.85	922.72	14,431,292.33	1,695,792.15	39.73772710	-80.803018
4,300.00	27.59	79.75	4,086.63	153.09	968.30	14,431,300.57	1,695,837.72	39.73774945	-80.802855
4,400.00	27.59	79.75	4,175.26	161.33	1,013.87	14,431,308.81	1,695,883.30	39.73777181	-80,802693
4,500.00	27.59	79.75	4,263.89	169.57	1,059.45	14,431,317.05	1,695,928.88	39.73779416	-80,80253
4,600.00	27.59	79.75	4,352.51	177.81	1,105.03	14,431,325.29	1,695,974.45	39.73781652	-80.802369
4,700.00	27.59	79.75	4,441.14	186.05	1,150,60	14,431,333.54	1,696,020.03	39,73783887	-80.802207
4,800.00	27.59	79.75	4,529.77	194.29	1,196.18	14,431,341.78	1,696,065.60	39,73786122	-80.802044
4,900.00	27.59	79.75	4,618.40	202.53	1,241.76	14,431,350.02	1 696 BEDEIVED	39 73788358	-80.801882
,,,,,,,,,,,,,,,,,,,,,,,,,,,,,,,,,,,,,,,	27.00	70,75	1,010,10	202,00	11237770	11,101,000,02	Office of Oil and	Gas	20,00,00

APR 17 2018





Database: Company: Project: DB_Jul2216dt_v14
Tug Hill Operating LLC
Marshall County, West Virginia

Site: Lily/Weller
Well: Weller 2 HM (F)
Wellbore: Original Hole
Design: rev0

Local Co-ordinate Reference:

TVD Reference: MD Reference: North Reference:

Survey Calculation Method:

Well Weller 2 HM (F)

GL @ 1273.00usft GL @ 1273.00usft

Grid Minimum Curvature

ned Survey									
Measured Depth (usft)	Inclination (°)	Azimuth	Vertical Depth (usft)	+N/-S (usft)	+E/-W (usft)	Map Northing (usft)	Map Easting (usft)	Latitude	Longitude
5,000.00	27,59	79.75	4,707.02	210.77	1,287.33	14.431,358.26	1,696,156.76	39,73790593	-80.80172
5,100.00	27.59	79,75	4,795.65	219.01	1,332.91	14,431,366.50	1,696,202.33	39,73792828	-80,80155
5,200.00	27.59	79.75	4,884.28	227.25	1,378,49	14,431,374.74	1,696,247.91	39.73795064	-80.80139
5,300.00	27.59	79.75	4,972.91	235,49	1,424.06	14,431,382,98	1,696,293.49	39.73797299	-80.80123
5,400.00	27.59	79.75	5,061.54	243.73	1,469.64	14,431,391,22	1,696,339.06	39.73799534	-80,8010
5,500.00	27,59	79.75	5,150.16	251.97	1,515.21	14,431,399.46	1,696,384.64	39.73801769	-80,8009
5,600.00	27.59	79.75	5,238.79	260.21	1,560.79	14,431,407.70	1,696,430.22	39.73804004	-80.8007
5,700.00	27.59	79.75	5,327.42	268.45	1,606.37	14,431,415.94	1,696,475.79	39.73806239	-80.8005
5,800.00	27.59	79.75	5,416.05	276.69	1,651.94	14,431,424.18	1,696,521.37	39.73808475	-80.8004
5,900.00	27.59	79.75	5,504.68	284.93	1,697.52	14,431,432.42	1,696,568.94	39.73810710	-80.8002
6,000.00	27.59	79.75	5,593.30	293.17	1,743.10	14,431,440.66	1,696,612.52	39.73812945	-80.8000
6,100.00	27.59	79.75	5,681.93	301.41	1,788.67	14,431,448.90	1,696,658.10	39.73815180	-80.7999
6,200.00	27.59	79.75	5,770.56	309.65	1,834.25	14,431,457.14	1,696,703.67	39.73817415	-80.7997
6,300.00	27.59	79.75	5,859.19	317.89	1,879.83	14,431,465.38	1,696,749.25	39.73819650	-80.7996
6,400.00	27.59	79.75	5,947.81	326.13	1,925.40	14,431,473,62	1,696,794.83	39.73821885	-80,7994
6,500.00	27.59	79.75	6,036.44	334.37	1,970.98	14,431,481.86	1,696,840.40	39.73824120	-80,7992
6,545.49	27.59	79.75	6,076.76	338.12	1,991.71	14,431,485,60	1,696,861.14	39.73825136	-80.7992
Begin 10	°/100' build/tu	ira							
6,600.00	29.63	90.33	6,124.64	340.29	2,017.63	14,431,487.77	1,696,887.05	39.73825716	-80,7991
6,700.00	35.14	105.99	6,209.21	332.19	2,070,14	14,431,479.68	1,696,939.57	39.73823462	-80,7989
6,800.00	42,15	117.47	6,287,36	308.73	2,127.72	14,431,456,22	1,696,997.15	39.73816982	-80.7987
6,900.00	50.02	126.06	6,356.73	270,60	2,188,62	14,431,418.09	1,697,058.05	39.73806474	-80,7985
7,000.00	58,39	132.82	6,415.21	218.98	2,250,99	14,431,366,47	1,697,120.41	39.73792258	-80.7982
7,100.00	67.06	138,44	6,461.03	155,42	2,312.93	14,431,302.91	1,697,182.35	39.73774764	-80,7980
7,200.00	75,90	143,38	6,492.78	81.86	2,372.55	14,431,229,35	1,697,241.98	39.73754525	-80.7978
7,300.00	84.83	147.94	6,509.50	0.53	2,428.06	14,431,148.02	1,697,297.48	39.73732156	-80,79766
7,346,45	89.00	150.00	6,512.00	-39.21	2,451.96	14,431,108.28	1,697,321.38	39.73721228	-80.7975
	.00° lateral se		.,				18.2010 \$100.0010		
7,400.00	89.00	150.00	6,512.94	-85.57	2,478.73	14,431,061,92	1,697,348.16	39.73708478	-80,7974
7,500.00	89.00	150,00	6,514.68	-172.16	2,528.72	14,430,975,33	1,697,398.15	39.73684666	-80,7973
7,600.00	89.00	150.00	6,516.43	-258.75	2,578.71	14,430,888.74	1,697,448.14	39.73660855	-80,7971
7,700.00	89.00	150.00	6,518.18	-345.34	2,628.71	14,430,802.15	1,697,498.13	39.73637044	-80.7969
7,800.00	89.00	150.00	6,519.93	-431.93	2,678.70	14,430,715.56	1,697,548.12	39.73613233	-80.7967
7,900.00	89.00	150.00	6,521.68	-518.52	2,728.69	14,430,628.97	1,697,598.12	39.73589422	-80,7965
8,000.00	89.00	150.00	6,523.43	-605.11	2,778.68	14,430,542.38	1,697,648.11	39.73565611	-80.7964
8,100.00	89.00	150.00	6,525.18	-691.70	2,828.68	14,430,455.79	1,697,698.10	39.73541799	-80.7962
8,200.00	89.00	150.00	6,526.92	-778.29	2,878.67	14,430,369.20	1,697,748.09	39.73517988	-80,7960
8,300.00	89.00	150.00	6,528.67	-864.88	2,928.66	14,430,282.61	1,697,798.09	39.73494177	-80.7958
8,400.00	89.00	150.00	6,530.42	-951.47	2,978.65	14,430,196,02	1,697,848.08	39.73470366	-80.7957
8,500.00	89.00	150.00	6,532.17	-1,038.06	3,028.65	14,430,109.43	1,697,898.07	39.73446554	-80.7955
8,600.00	89.00	150.00	6,533.92	-1,124.64	3,078.64	14,430,022.84	1,697,948.06	39.73422743	-80.7953
8,700.00	89.00	150.00	6,535.67	-1,211.23	3,128.63	14,429,936.25	1,697,998.06	39.73398931	-80.7951
8,800.00	89.00	150.00	6,537.42	-1,297.82	3,178.62	14,429,849,66	1,698,048.05	39.73375120	-80.7950
8,900.00	89.00	150.00	6,539.16	-1,384.41	3,228.62	14,429,763.08	1,698,098.04	39.73351309	-80.7948
9,000.00	89.00	150.00	6,540.91	-1,471.00	3,278.61	14,429,676.49	1,698,148.03	39.73327497	-80.7946
9,100.00	89.00	150.00	6,542.66	-1,557.59	3,328.60	14,429,589.90	1,698,198.03	39.73303686	-80.7944
9,200.00	89.00	150.00	6,544.41	-1,644.18	3,378.59	14,429,503.31	1,698,248.02	39.73279874	-80,7942
9,300.00	89.00	150.00	6,546.16	-1,730.77	3,428.58	14,429,416.72	1,698,298.01	39.73256063	-80.7941
9,400.00	89.00	150,00	6,547.91	-1,817.36	3,478.58	14,429,330,13	1,698,348.00	39.73232251	-80.7939
9,500.00	89.00	150.00	6,549.65	-1,903.95	3,528.57	14,429,243.54	1,698,397.99	39.73208439	-80.7937
9,600.00	89.00	150.00	6,551.40	-1,900.54	3,578.56	14,429,156.95	1,698,447.99	39.73184628	-80.7935
9,700.00	89.00	150.00	6,553.15	-2,077.13	3,628.55	14,429,070.36	1,698,497.98	39.73160816	-80.7934
9,800.00	89.00	150.00	6,554.90	-2,163.72	3,678.55	14,428,983.77		EIVED 39.73137004	-80.7932
0,000.00	89.00	150.00	6,556.65	-2,163.72	3,728.54	14,428,897.18	REC	Dil and 999 113193	-80.7930



Database: Company: Project:

DB_Jul2216dt_v14 Tug Hill Operating LLC Marshall County, West Virginia

Site: Lily/Weller Well: Weller 2 HM (F) Original Hole Wellbore: rev0

Local Co-ordinate Reference:

TVD Reference: MD Reference: North Reference: Survey Calculation Method: Well Weller 2 HM (F) GL @ 1273.00usft GL @ 1273,00usft

Grid

Minimum Curvature

nned Survey									
Measured Depth (usft)	Inclination (°)	Azimuth	Vertical Depth (usft)	+N/-S (usft)	+E/-W (usft)	Map Northing (usft)	Map Easting (usft)	Latitude	Longitude
10,000,00	89.00	150.00	6,558.40	-2,336,90	3,778.53	14,428,810,59	1,698,647.96	39.73089381	-80,792879
10,100.00	89.00	150.00	6,560.15	-2,423.48	3,828,52	14,428,724,00	1,698,697.95	39.73065569	-80.792702
10,200.00	89.00	150.00	6,561.89	-2,510.07	3,878.52	14,428,637.41	1,698,747.94	39.73041757	-80.79252
10,300.00	89.00	150.00	6,563.64	-2,596,66	3,928,51	14,428,550,83	1,698,797.93	39.73017945	-80.79234
10,400.00	89.00	150.00	6,565.39	-2,683.25	3,978.50	14,428,464,24	1,698,847.93	39.72994133	-80.79217
10,500.00	89.00	150.00	6,567.14	-2,769.84	4,028.49	14,428,377,65	1,698,897.92	39,72970322	-80.79199
10,600.00	89.00	150.00	6,568.89	-2,856.43	4,078.49	14,428,291.06	1,698,947.91	39.72946510	-80.79181
10,700.00	89.00	150.00	6,570.64	-2,943.02	4,128.48	14,428,204.47	1,698,997.90	39.72922698	-80.79164
10,800.00	89.00	150.00	6,572.38	-3,029.61	4,178.47	14,428,117.88	1,699,047.89	39.72898886	-80.79146
10,900.00	89.00	150.00	6,574.13	-3,116.20	4,228.46	14,428,031.29	1,699,097.89	39.72875074	-80.79128
11,000.00	89.00	150.00	6,575.88	-3,202.79	4,278.45	14,427,944.70	1,699,147.88	39.72851262	-80.79110
11,100.00	89.00	150.00	6,577.63	-3,289.38	4,328.45	14,427,858.11	1,699,197.87	39.72827450	-80,79093
11,200.00	89.00	150.00	6,579.38	-3,375.97	4,378.44	14,427,771.52	1,699,247.86	39.72803638	-80.79075
11,300,00	89.00	150.00	6,581.13	-3,462.56	4,428.43	14,427,684.93	1,699,297.86	39.72779825	-80.79057
11,400.00	89.00	150.00	6,582.88	-3,549,15	4,478.42	14,427,598.34	1,699,347.85	39,72756013	-80.79040
11,500,00	89.00	150.00	6,584.62	-3,635.73	4,528.42	14,427,511.75	1,699,397.84	39.72732201	-80.79022
11,600.00	89.00	150.00	6,586,37	-3,722.32	4,578.41	14,427,425,16	1,699,447.83	39.72708389	-80.79004
11,700.00	89.00	150.00	6,588.12	-3,808,91	4,628.40	14,427,338,57	1,699,497.83	39.72684577	-80.78986
11,800.00	89.00	150.00	6,589.87	-3,895.50	4,678.39	14,427,251.99	1,699,547.82	39.72660764	-80,78969
11,900.00	89.00	150.00	6,591.62	-3,982.09	4,728.39	14,427,165.40	1,699,597.81	39.72636952	-80,78951
12,000.00	89.00	150.00	6,593.37	-4,068.68	4,778.38	14,427,078.81	1,699,647.80	39.72613140	-80.78933
12,100.00	89.00	150.00	6,595.11	-4,155.27	4,828.37	14,426,992.22	1,699,697.80	39.72589327	-80.78916
12,200.00	89.00	150.00	6,596.86	-4,241.86	4,878.36	14,426,905.63	1,699,747.79	39.72565515	-80,78898
12,300.00	89.00	150.00	6,598.61	-4,328.45	4,928.36	14,426,819.04	1,699,797.78	39.72541703	-80.78880
12,400.00	89.00	150.00	6,600.36	-4,415.04	4,978.35	14,426,732.45	1,699,847.77	39.72517890	-80.78862
12,500.00	89.00	150.00	6,602.11	-4,501.63	5,028.34	14,426,645.86	1,699,897.76	39.72494078	-80.78845
12,600.00	89.00	150.00	6,603.86	-4,588.22	5,078.33	14,426,559.27	1,699,947.76	39.72470265	-80.78827
12,700.00	89.00	150.00	6,605.61	-4,674.81	5,128.32	14,426,472.68	1,699,997.75	39.72446453	-80.78809
12,800.00	89.00	150.00	6,607.35	-4,761.40	5,178.32	14,426,386.09	1,700,047.74	39.72422640	-80.78792
12,900.00	89.00	150.00	6,609.10	-4,847.99	5,228.31	14,426,299.50	1,700,097.73	39.72398828	-80.78774
13,000.00	89.00	150.00	6,610.85	-4,934.57	5,278.30	14,426,212.91	1,700,147.73	39.72375015	-80,78756
13,100.00	89.00	150.00	6,612,50	-5,021,16	5,328.29	14,426,126,32	1,700,197.72	39.72351203	-80.78739
13,200.00	89.00	150,00	6,614.35	-5,107,75	5,378.29	14,426,039.74	1,700,247.71	39.72327390	-80,78721
13,300.00	89,00	150.00	6,616.10	-5,194.34	5,428.28	14,425,953.15	1,700,297.70	39.72303577	-80.78703
13,400,00	89.00	150,00	6,617.84	-5,280,93	5,478,27	14,425,866.56	1,700,347.70	39.72279765	-80,78685
13,500.00	89.00	150.00	6,619.59	-5,367.52	5,528.26	14,425,779.97	1,700,397.69	39.72255952	-80,78668
13,600.00	89.00	150.00	6,621.34	-5,454,11	5,578,26	14,425,693,38	1,700,447.68	39.72232139	-80,78650
13,700.00	89.00	150.00	6,623.09	-5,540.70	5,628.25	14,425,606.79	1,700,497.67	39.72208326	-80.78632
13,800.00	89.00	150.00	6,624.84	-5,627.29	5,678.24	14,425,520.20	1,700,547.67	39.72184513	-80.78615
13,900.00	89.00	150.00	6,626.59	-5,713.88	5,728.23	14,425,433.61	1,700,597.66	39.72160701	-80.78597
14,000.00	89.00	150.00	6,628.34	-5,800.47	5,778.23	14,425,347.02	1,700,647.65	39.72136888	-80.78579
14,100.00	89.00	150.00	6,630.08	-5,887.06	5,828.22	14,425,260.43	1,700,697.64	39.72113075	-80.78561
14,200.00	89.00	150.00	6,631.83	-5,973.65	5,878.21	14,425,173.84	1,700,747.63	39.72089262	-80.78544
14,266.77	89.00	150.00	6,633.00	-6,031.46	5,911.59	14,425,116.03	1,700,781.01	39.72073363	-80.78532

RECEIVED Office of Oil and Gas





Database: Company: Project:

DB_Jul2216dt_v14 Tug Hill Operating LLC Marshall County, West Virginia

Lily/Weller Site: Well: Weller 2 HM (F) Wellbore: Original Hole Design:

rev0

Local Co-ordinate Reference:

TVD Reference: MD Reference: North Reference:

Survey Calculation Method:

Well Weller 2 HM (F) GL @ 1273.00usft GL @ 1273.00usft

Grid

Minimum Curvature

Design Targets									
Target Name - hit/miss target - Shape	Dip Angle	Dip Dir.	TVD (usft)	+N/-S (usft)	+E/-W (usft)	Northing (usft)	Easting (usft)	Latitude	Longitude
Weller 2HM LP - plan hits target cer - Point	0.00 nter	0.00	6,512.00	-39.21	2,451.96	14,431,108.28	1,697,321.38	39.73721228	-80.79757972
Weller 2HM BHL - plan hits target cer - Point	0.00 nter	0.00	6,633.00	-6,031.46	5,911.59	14,425,116.03	1,700,781.01	39.72073363	-80.78532433

Plan Annotations					
Measured	Vertical Local Coordinates		dinates		
Depth	Depth	+N/-S	+E/-W		
(usft)	(usft)	(usft)	(usft)	Comment	
1,500.00	1,500.00	0.00	0.00	KOP Begin 2°/100' build	
2,000.00	1,997.47	0.00	43.52	Begin 2°/100' build/turn	
2,891.62	2,838.41	37.03	326.41	Begin 27.59° tangent	
6,545.49	6,076.76	338.12	1,991.71	Begin 10°/100' build/turn	
7,346.45	6,512.00	-39.21	2,451.96	Begin 89.00° lateral section	
14,266.77	6,633.00	-6,031.46	5,911.59	PBHL/TD 14266.77 MD/6633.00 TVD	

RECEIVED Office of Oil and Gas

APR 1 7 2018

WW-9 (4/16)

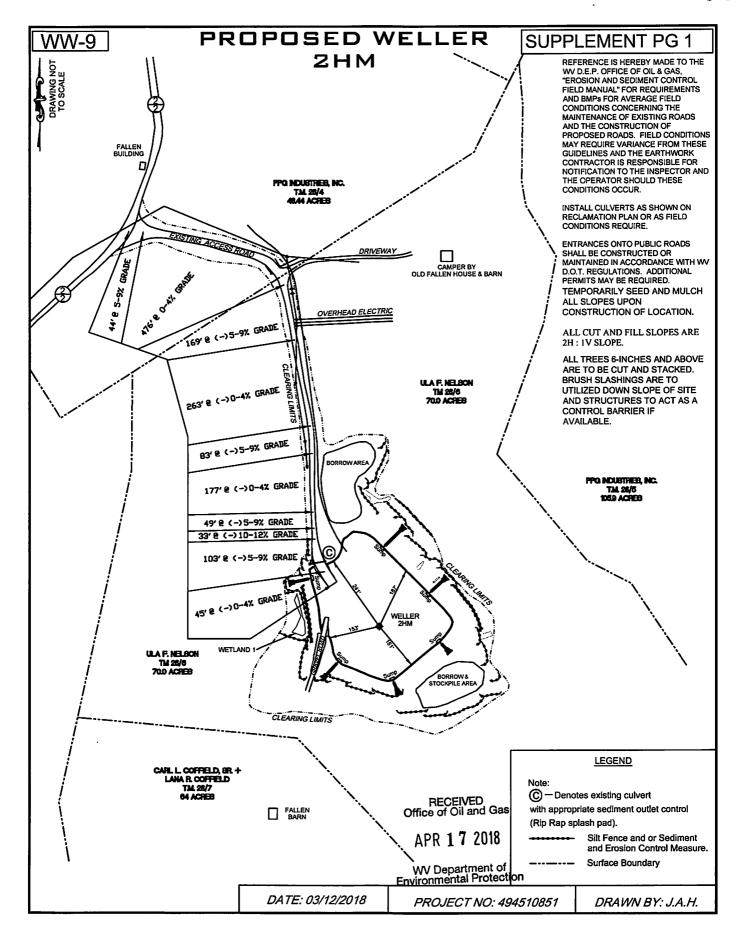
API Number	47 -	051	
Ope	rator	s We	II No. Weller 2HM

STATE OF WEST VIRGINIA DEPARTMENT OF ENVIRONMENTAL PROTECTION OFFICE OF OIL AND GAS

FLUID	S/ CUTTINGS DISPOSAL	& RECLAMATION PLAN	
Operator Name Tug Hill Operating, LLC	titi (mg	OP Code 494510851	11000
Watershed (HUC 10) French Creek - Ohi	o River Q	uadrangle New Martinsville 7.5'	
Do you anticipate using more than 5,000 b Will a pit be used? Yes No	✓		No
If so, please describe anticipated	pit waste: AST Tanks with proper	r containment will be used for staging fresh water for	frac and flow back water
Will a synthetic liner be used in t	he pit? Yes No _	✓ If so, what ml.? ANT Tarks will a used	t with proper cor laborate
Proposed Disposal Method For T	reated Pit Wastes:		
Land Application Underground In Reuse (at API	njection (UIC Permit Numb	er_UIC 2459, UIC 965, UIC 359, UIC 200732	2540, UIC 2D0732523)
	al (Supply form WW-9 for	lisposal location)	
Will closed loop system be used? If so, de	scribe: Yes - For Vertical an	d Horizontal Drilling	
Drilling medium anticipated for this well (vertical and horizontal)? Ai	r, freshwater, oil based, etc. Air for vo	ertical / Oil for Horizontal
-If oil based, what type? Synthet	ic, petroleum, etc. Synthetic C	III Base /	
Additives to be used in drilling medium?_	Barile for weight		400
Drill cuttings disposal method? Leave in p		etc. All drill cuttings to be disposed of in	a Landfill
-If left in pit and plan to solidify			
		WF-1021 / WV0109165) and Westmoreland Sanitary Landill, LLC	(SAN1405/PA DEP EC#1385426)
Permittee shall provide written notice to the West Virginia solid waste facility. The not where it was properly disposed.	e Office of Oil and Gas of a ice shall be provided within	ny load of drill cuttings or associated 24 hours of rejection and the permitt	waste rejected at any ce shall also disclose
on August 1, 2005, by the Office of Oil an provisions of the permit are enforceable b law or regulation can lead to enforcement	d Gas of the West Virginia I by law. Violations of any te action., nat I have personally exami erete and that, based on m the information is true, acc	rm or condition of the general perm ned and am familiar with the infor- ry inquiry of those individuals im- curate, and complete. I am aware	tion. I understand that the nit and/or other applicable mation submitted on this mediately responsible for
Company Official Signature	1		
Company Official (Typed Name) Sean G	apper	21 - 1115	
Company Official Title Engineer	<i>V</i>		DECEMED.
			Office of Oil and Gas
Subscribad and sworn before me this	1 day of Ma	VOM , 20 8	APR 1 7 2018
Carle Milling	- Kathin M	ACCUMENT Notary Public	WV Department of Environmental Protection
My commission expires	5/8/2021		KAITLIN MCCAWLEY
			Comm. Expires 05-08-20
		1 3000	Notary ID 131118468

Lime 3 Tons/acre or to correct to pH 6.5 Fertilizer type 10-20-20 Fertilizer amount 500 Ibs/acre Mulch 2.5 Tons/acre Seed Mixtures Temporary Permanent Seed Type Ibs/acre Seed Type Ibs Annual Ryegrass 40 Orchard Grass Spring Oats 96 Ladino White Clover Attach: Maps(s) of road, location, pit and proposed area for land application (unless engineered plans including this inleprovided). If water from the pit will be land applied, include dimensions (L x W x D) of the pit, and dimension acreage, of the land application area. Photocopied section of involved 7.5' topographic sheet. Plan Approved by: Comments: Title: O, f + Cas lugge for Date: 3/28/8 Field Reviewed? Yes No	9	Prevegetation pl	H 6.0
Fertilizer amount 500 Ibs/acre	Lime Tons/acre or to correct to	pH 6.5	
Seed Mixtures Seed Mixtures	Fertilizer type 10-20-20	-	
Temporary Seed Type lbs/acre Seed Type lbs Annual Ryegrass 40 Orchard Grass Spring Oats 96 Ladino White Clover Attach: Maps(s) of road, location, pit and proposed area for land application (unless engineered plans including this information) acreage, of the land application area. Photocopied section of involved 7.5' topographic sheet. Plan Approved by: Juniform Comments: Comments: Title: Oil + Cas lungeater Date: 3/28/8	Fertilizer amount 500	lbs/acre	
Seed Type ibs/acre Seed Type lbs Annual Ryegrass 40 Orchard Grass Spring Oats 96 Ladino White Clover Attach: Maps(s) of road, location, pit and proposed area for land application (unless engineered plans including this inf provided). If water from the pit will be land applied, include dimensions (L x W x D) of the pit, and dimension acreage, of the land application area. Photocopied section of involved 7.5' topographic sheet. Plan Approved by: Current Comments: Date: 3/28/8	Mulch 2.5 Ton	ıs/acre	
Seed Type lbs/acre Seed Type lbs Annual Ryegrass 40 Orchard Grass Spring Oats 96 Ladino White Clover Attach: Maps(s) of road, location, pit and proposed area for land application (unless engineered plans including this inforovided). If water from the pit will be land applied, include dimensions (L x W x D) of the pit, and dimension acreage, of the land application area. Photocopied section of involved 7.5' topographic sheet. Plan Approved by: Current Comments: Date: 3/28/8	s	eed Mixtures	
Seed Type lbs/acre Seed Type lbs Annual Ryegrass 40 Orchard Grass Spring Oats 96 Ladino White Clover Attach: Maps(s) of road, location, pit and proposed area for land application (unless engineered plans including this interprovided). If water from the pit will be land applied, include dimensions (L x W x D) of the pit, and dimension acreage, of the land application area. Photocopied section of involved 7.5' topographic sheet. Plan Approved by: Comments: Title: O, I + Cas luspecto Date: 3/28/8			nnent
Annual Ryegrass 40 Spring Oats 96 Ladino White Clover Attach: Maps(s) of road, location, pit and proposed area for land application (unless engineered plans including this introvided). If water from the pit will be land applied, include dimensions (L x W x D) of the pit, and dimension acreage, of the land application area. Photocopied section of involved 7.5' topographic sheet. Plan Approved by: Comments: Title: O, I + Cas luspector Date: 3/28/8		Seed Type	lbs/acre
White Clover Attach: Maps(s) of road, location, pit and proposed area for land application (unless engineered plans including this introvided). If water from the pit will be land applied, include dimensions (L x W x D) of the pit, and dimension acreage, of the land application area. Photocopied section of involved 7.5' topographic sheet. Plan Approved by: Comments: Title: O, I + Cars lung enter Date: 3/28/8		Orchard Grass	12
Attach: Maps(s) of road, location, pit and proposed area for land application (unless engineered plans including this information). If water from the pit will be land applied, include dimensions (L x W x D) of the pit, and dimension acreage, of the land application area. Photocopied section of involved 7.5' topographic sheet. Plan Approved by: Comments: Title: O, I + Cas lunge for Date: 3/28/8	Spring Oats 96	Ladino	3
Maps(s) of road, location, pit and proposed area for land application (unless engineered plans including this inf provided). If water from the pit will be land applied, include dimensions (L x W x D) of the pit, and dimension acreage, of the land application area. Photocopied section of involved 7.5' topographic sheet. Plan Approved by: Comments: Title: 0, 1 + Cas luspector Date: 3/28/8		White Clover	2
Title: 0;1 + Cas luspector Date: 3/28/8			
	an Approved by: Jan Uniteds	•	
	7)	•	
	7)		
	7)		
	7)		
	7)		
	7)		
	7)		
Field Reviewed? Yes () No	omments:		
	omments:	Date: 3/28/8	Of RE

WV Department of Environmental Protection



WW-9

PROPOSED WELLER 2HM

SUPPLEMENT PG 2



CANONSBURG, PA 15317

1" = 2000'



Well Site Safety Plan Tug Hill Operating, LLC

3/18/18

Well Name: Weller 2HM

Pad Location: Lily Pad

Marshall County, West Virginia

UTM (meters), NAD83, Zone 17:

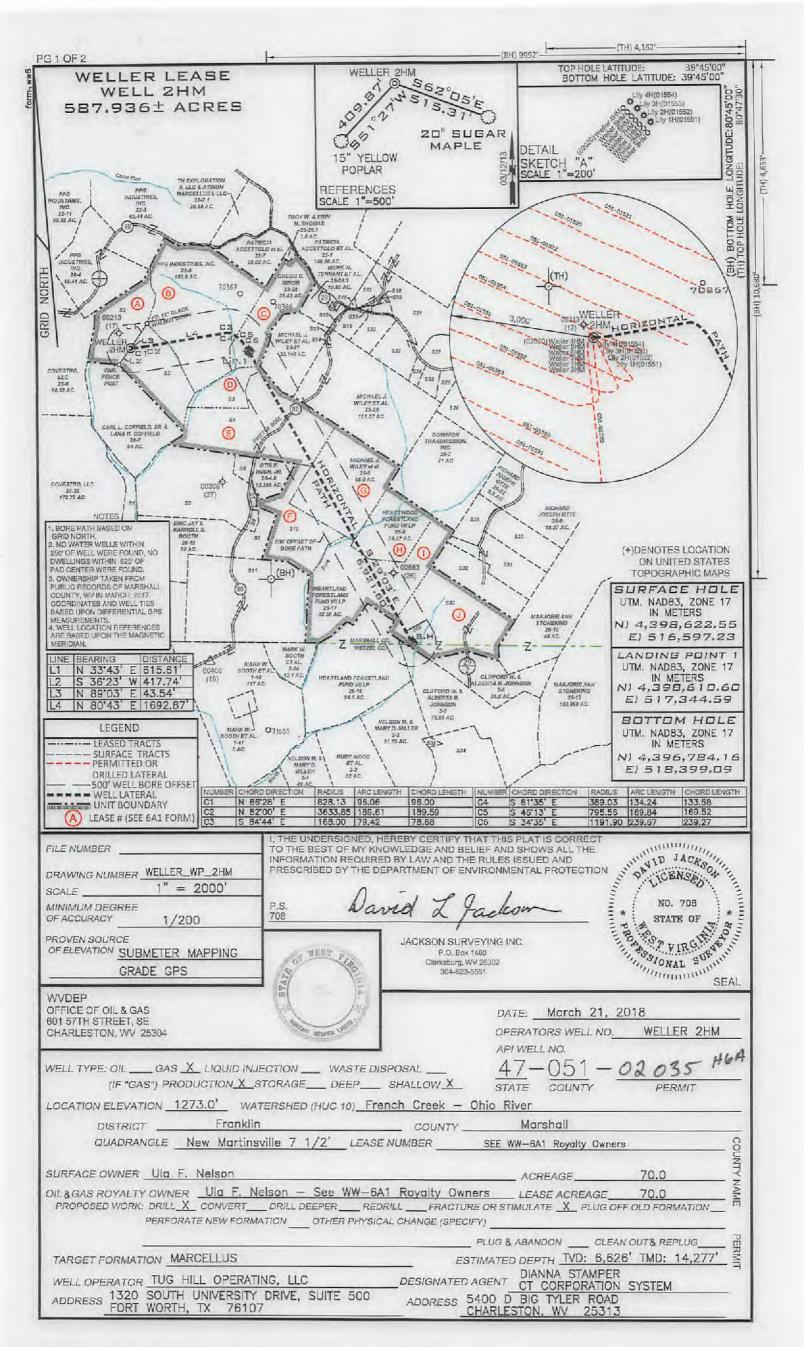
Northing: 4,398,622.55 Easting: 516,597.23

March 2018

RECEIVED Office of Oil and Gas

APR 17 2018


WV Department of Environmental Protection



PG 2 OF 2

WELLER LEASE WELL N-2HM 587.936± ACRES

Number	TAX MAP-PARCEL	SURFACE OWNERS	ACRES
S1	27-23	ROBERT F. ROTHLISBERGER	35.77
S2	28-6	ULA F. NELSON	70.00
S3	26-1	EDWIN BOOTH ANDERSON & MARK W. ANDERSON	12.94
54	26-2	EDWIN BOOTH ANDERSON & MARK W. ANDERSON	67.50
S5	26-4.5	ERIC JAY BOOTH	74.388
S6	26-4	JAMES R. & MELODY A. ANDERSON	3.887
S7	26-4.2	OTIS S. & GLENDA RUSH	1.58
SB	26-4.1	OTIS S. RUSH ET UX.	12.188
S9	26-4.3	CRYSTAL & RANDOPH F. MATASK	2.253
S10	26-4.4	OTIS F. & GLENDA M. RUSH	39.436
511	26-18	ERIC JAY BOOTH	94.00
S12	23-23	MICHAEL J. WILEY ET AL	1.00
S13	23-24	MICHAEL J. WILEY ET AL	0.25
S14	23-25	ARTHUR A. WILEY	0.43
S15	23-22	DANIEL D. RHYAND & LAUREL R. GREENE	5.25
516	23-29	JAMES WILEY	0.25
S17	23-18.1	MARK A. YOHO	7.80
S18	23-20	CHRISTIAN CHURCH	0.20
S19	23-19	DOTY CEMETERY	1.00
520	23-21	MARK A. YOHO & MARK E. YOHO	0.588
S21	23-18	ABE J. HOCHSTETLER	35.38
S22	23-17.1	CURTIS E. HALL, ET UX	10.05
S23	23-17.2	DICK JR. & CAROL J. ROWAN	14.92
S24	23-17.4	TAMMY D. MEADOWS	2.605
S25	23-17	TAMMY & THOMAS E. BROWN	4.62
S26	23-17.3	WILLIAM & KATHERINE FLEWELLING	5.018
S27	23-16	ROY FRIEND YOHO SR.	18.03
528	23-14	DOMINION TRANSMISSION INC.	59.50
S29	26-23	RICHARD JOSEPH OTTE	11.34
S30	26-09	THERESA A. WALTON, TRUSTEE OF ROBERT D. & BONNIE L. OLIVER TRUST	21.75
S31	26-10	THERESA A. WALTON, TRUSTEE OF ROBERT D. & BONNIE L. OLIVER TRUST	24.94
S32	26-14	THERESA A. WALTON, TRUSTEE OF ROBERT D. & BONNIE L. OLIVER TRUST	27.56
S33	26-15	THERESA A. WALTON, TRUSTEE OF ROBERT D. & BONNIE L. OLIVER TRUST	69.00
S34	2-4	EDITH SALEM & LISA G. LARSON	56.25
S35	2-4.1	TYRONE SULTZBACH & RICHARD WOLF	1.00



P.S. David L Jackson



OPERATOR'S

WELL #: Weller 2HM

DISTRICT: Franklin

COUNTY: Marshall

STATE: WV

WELL PLAT

PAGE 2 OF 2

DATE: 03/21/2018

47 051 02035

WW-6A1 (5/13)

Operator's Well No. Weller 2HM

INFORMATION SUPPLIED UNDER WEST VIRGINIA CODE Chapter 22, Article 6A, Section 5(a)(5) IN LIEU OF FILING LEASE(S) AND OTHER CONTINUING CONTRACT(S)

Under the oath required to make the verification on page 1 of this Notice and Application, I depose and say that I am the person who signed the Notice and Application for the Applicant, and that –

- (1) the tract of land is the same tract described in this Application, partly or wholly depicted in the accompanying plat, and described in the Construction and Reclamation Plan;
- (2) the parties and recordation data (if recorded) for lease(s) or other continuing contract(s) by which the Applicant claims the right to extract, produce or market the oil or gas are as follows:

Lease Name or
Number Grantor, Lessor, etc. Grantee, Lessee, etc. Royalty Book/Page

*See attached pages

Office of Oil and Gas

APR 1 7 2018

Environmental Protection

Acknowledgement of Possible Permitting/Approval In Addition to the Office of Oil and Gas

The permit applicant for the proposed well work addressed in this application hereby acknowledges the possibility of the need for permits and/or approvals from local, state, or federal entities in addition to the DEP, Office of Oil and Gas, including but not limited to the following:

- WV Division of Water and Waste Management
- WV Division of Natural Resources WV Division of Highways
- U.S. Army Corps of Engineers
- U.S. Fish and Wildlife Service
- County Floodplain Coordinator

The applicant further acknowledges that any Office of Oil and Gas permit in no way overrides, replaces, or nullifies the need for other permits/approvals that may be necessary and further affirms that all needed permits/approvals should be acquired from the appropriate authority before the affected activity is initiated.

Well Operator:	Tug Hill Operating, LLC	
By:	Amy L. Miller any Shiller	
Its:	Permitting Specialist - Appalachia Region	

WW-6A1 Supplemer

122	WW-6A1 Su	ıpplem	nent		o Gass	JO DE RESPERTA							Operator's W	/ell No. <u>Weller - 2</u>
ນ. ວົ	Lease No.	Tags	Parcel	Lessor	Lesse D C O	O O I ≃Bavatry	Book	Page	Assignment	Assignment	Assignment	Assignment	Assignment	Assignment
7	10°14572	A	5-28-6	VICKI LYNN WOOD	CHESADEAKE APPAIACH A PRESENT	ronmental Pro	681	326	27/321 Chesapeake Appalachia LLC and Statoil USA Onshore Properties Inc to Gastar Exploration USA, Inc and Atinum Marcellus I LLC		36/9 Gastar Exploration Inc to		N/A	N/A
\ •	10*14573	A	5-28-6	AARON D LITMAN	CHESAPEAKE APPALACHIA LLC	1/8+	681	317	27/321 Chesapeake Appalachia LLC and Statoil USA Onshore Properties Inc to Gastar Exploration USA, Inc and Atinum Marcellus I LLC	21/41 Gastar Exploration USA, Inc merger Gastar Exploration Inc	· · · · · · · · · · ·	40/552 TH Exploration II, LLC to TH Exploration, LLC	N/A	N/A
1	10*14574	A	5-28-6	KLOVA ANN MORRIS	CHESAPEAKE APPALACHIA LLC	1/8+	681	320	22/200 Chesapeake Appalachia LLC to Statoil USA Onshore Properties Inc 32.5%	27/321 Chesapeake Appalachia LLC and Statoil USA Onshore Properties Inc to Gastar Exploration USA, Inc and Atinum Marcellus I LLC	21/41 Gastar Exploration USA, Inc merger Gastar Exploration Inc	36/9 Gastar Exploration Inc to TH Exploration II, LLC	40/552 TH Exploration II, LLC to TH Exploration, LLC	N/A
1	LO*14575	Α	5-28-6	REVA JUNE ICARD	CHESAPEAKE APPALACHIA LLC	1/8+	681	323	22/200 Chesapeake Appalachia LLC to Statoil USA Onshore Properties Inc 32.5%	27/321 Chesapeake Appalachla LLC and Statoil USA Onshore Properties Inc to Gastar Exploration USA, Inc and Atlnum Marcellus I LLC	21/41 Gastar Exploration USA, Inc merger Gastar Exploration Inc	36/9 Gastar Exploration Inc to TH Exploration II, LLC	40/552 TH Exploration II, LLC to TH Exploration, LLC	N/A
1	10*14576	A	5-28-6	WILLIAM L LITMAN	CHESAPEAKE APPALACHIA LLC	1/8+	681	329	22/200 Chesapeake Appalachia LLC to Statoll USA Onshore Properties Inc 32.5%	Exploration USA, Inc and Atinum	21/41 Gastar Exploration USA, Inc merger Gastar Exploration Inc	36/9 Gastar Exploration Inc to TH Exploration II, LLC	40/552 TH Exploration II, LLC to TH Exploration, LLC	N/A
1	10*14577	A	5-28-6	ULA NELSON	CHESAPEAKE APPALACHIA LLC	1/8+	681	332	22/200 Chesapeake Appalachia LLC to Statoii USA Onshore Properties Inc 32.5%	27/321 Chesapeake Appalachia LLC and Statoil USA Onshore Properties Inc to Gastar Exploration USA, Inc and Atinum Marcellus I LLC	21/41 Gastar Exploration USA, Inc merger Gastar Exploration Inc	36/9 Gastar Exploration Inc to TH Exploration II, LLC	40/552 TH Exploration II, LLC to TH Exploration, LLC	N/A
	LO*14578	A	5-28-6	BETTY KNOWLES	GASTAR EXPLORATION USA INC	1/8+	767	36	27/639 Gastar to Atlnum Marcellus I LLC (partial assign 50%)	21/41 Gastar Exploration USA, Inc merger Gastar Exploration Inc		40/552 TH Exploration II, LLC to TH Exploration, LLC	N/A	.n/a
1	L0*14300	В	5-28-5	PPG INDUSTRIES, INC.	GASTAR EXPLORATION USA, INC.	1/8+	725	123	36/9 Gastar Exploration Inc to TH Exploration II, LLC	N/A	N/A	N/A	N/A	N/A
1	10*14304	В	5-28-5	RUTH MAE DULANEY	GASTAR EXPLORATION USA INC	1/8+	749	530	36/9 Gastar Exploration Inc to TH Exploration II, LLC	40/552 TH Exploration II, LLC to TH Exploration, LLC	N/A	N/A	N/A	N/A

38	NW-6A1 S	Supplem	ent										Operator's W	/ell No. <u>Weller - 2</u>
1	Lease No.	Tags	Parcel	Lessor	Lessee	Royalty	Book	Page	Assignment	Assignment	Assignment	Assignment	Assignment	Assignment
0 1 5 1	.0*14305	В	5-28-5	HELEN BOWMAN	GASTAR EXPLORATION USA INC	1/8+	749	362	36/9 Gastar Exploration Inc to TH Exploration II, LLC	40/552 TH Exploration II, LLC to	N/A	n/a	N/A	N/A
ץ ק	.0 *1 4306	В	5-28-5	RANDY GODDARD	Gastar exploration USA Inc	1/8+	759	248	36/9 Gastar Exploration Inc to TH Exploration II, LLC	40/552 TH Exploration II, LLC to TH Exploration, LLC	N/A	n/a	RECEIVED Gas	APR 1 7 2018 WV Department of nvironmental Protection
	LO*21218	c	5-23-28	GREGG D MINOR	TH EXPLORATION, LLC	1/8+	952	647	N/A	N/A	N/A	N/A	Office of C	APR 1 www.Depa
	10*14916	D		MARK W BOOTH	GASTAR EXPLORATION INC	1/8+	836	110			N/A	N/A	N/A	N/A
	10*14917	D	5-26-1	EDWIN BOOTH ANDERSON	GASTAR EXPLORATION INC	1/8+	836	108	36/9 Gastar Exploration Inc to		N/A	N/A	N/A	N/A
									36/9 Gastar Exploration Inc to	40/552 TH Exploration II, LLC to				
1	IO*14916	E	5-26-2	MARK W BOOTH	GASTAR EXPLORATION INC	1/8+	836	110	TH Exploration II, LLC 36/9 Gastar Exploration Inc to	TH Exploration, LLC 40/552 TH Exploration II, LLC to	N/A	N/A	N/A	N/A
	10*14917	E		EDWIN BOOTH ANDERSON ALLEN J AND BARBARA A SMITH	GASTAR EXPLORATION INC CHESAPEAKE APPALACHIA LLC	1/8+	836	108	TH Exploration II, LLC 23/16 Chesapeake Appalachia, LLC to Statoil USA Onshore Properties, Inc	TH Exploration, LLC 33/110 Chesapeake Appalachia, LLC to SWN Production Company, LLC	N/A 850/396 Statoil USA Onshore Properties inc and SWN Production Company LLC	N/A 33/424 Statoil USA Onshore Properties Inc to SWN Exchange Titleholder LLC	19/624 SWN Exchange Titleholder LLC and SWN Production Company, LLC (merger)	41/256 SWN Production Company, LLC to TH Explora
	10*17153 10*17137	F		MARK E AND VALERIE J SMITH	CHESAPEAKE APPALACHIA LLC	1/8+	685	521	22/235 Chesapeake Appalachia, LLC to Statoil USA Onshore Properties, Inc	33/110 Chesapeake Appalachia, LLC to SWN Production Company	850/396 Statoil USA Onshore	33/424 Statoil USA Onshore Properties Inc to SWN Exchange Titleholder LLC	19/624 SWN Exchange Titleholder LLC and SWN Production Company, LLC (merger)	41/256 SWN Production Company, LLC to TH Explorat LLC

Lease No.	Tags	Parcel	Lessor	Lessee	Royalty	Book	Page	Assignment	Assignment	Assignment	Assignment	Assignment	Assignment
10*17187	F		MARK E AND VALERIE SMITH	CHESAPEAKE APPALACHIA LLC	1/8+	710	107	33/110 Chesapeake Appalachia, LLC to SWN Production Company, LLC	850/396 Statoil USA Onshore Properties Inc and SWN Production Company LLC	33/424 Statoil USA Onshore Properties Inc to SWN Exchange Titleholder LLC	19/624 SWN Exchange Titleholder LLC and SWN Production Company, LLC (merger)	41/256 SWN Production Company, LLC to TH Exploration, LLC	N/A
10*14742	G	5-26-5	SUSAN GORE	GASTAR EXPLORATION USA INC	1/8+	790	505	36/9 Gastar Exploration Inc to TH Exploration II, LLC	N/A	N/A	N/A	N/A	APR 1 7 2018 WW Department of Environmental Protection
10*14744	G	5-26-5	THE SAMUEL MILTON SHEETS TRUST	GASTAR EXPLORATION USA INC	1/8+	791	637	36/9 Gastar Exploration Inc to TH Exploration II, LLC	N/A	N/A	N/A	N/A	APR J
10*14745	G	5-26-5	RALPH B. TAYLOR	GASTAR EXPLORATION USA INC	1/8+	794	485	36/9 Gastar Exploration Inc to TH Exploration II, LLC	40/552 TH Exploration II, LLC to TH Exploration, LLC	N/A	N/A	N/A	N/A
10*14746	G	5-26-5	CHESTNUT HOLDINGS INC	GASTAR EXPLORATION INC	1/8+	827	542	36/9 Gastar Exploration Inc to TH Exploration II, LLC	40/552 TH Exploration II, LLC to TH Exploration, LLC	N/A	N/A	N/A	N/A
10*17716	G	5-26-5	MICHAEL J AND BARBARA L WILEY	TH EXPLORATION LLC	1/8+	919	638	N/A	N/A	N/A	n/a	N/A	N/A
10*17777	G	5-26-5	MICHELLE E AND ROBERT T BAKER	TH EXPLORATION LLC	1/8+	921	128	N/A	N/A	N/A	N/A	N/A	n/a
10*21420	G	5-26-5	DAVID D BURKETT	TH EXPLORATION, LLC	1/8+	957	3	N/A	N/A	N/A	n/a	N/A	N/A
10*21421	G	5-26-5	BRYANNA FLYNN RANKIN	TH EXPLORATION LLC	1/8+	957	5	IN/A	N/A	N/A	N/A	n/A	N/A

Zwv	V-6A1 Sı	upplem	ent										Operator's	Well No. <u>Weller - 2</u>
د	Lease No.	Tags	Parcel	Lessor	Lessee	Royalty	Book	Page	Assignment	Assignment	Assignment	Assignment	Assignment	Assignment
10*21	1437	G	5-26-5	REBECCA AND ROBERT MCMILLAN	TH EXPLORATION, LLC	1/8+	957	1	N/A	N/A	N/A	N/A	N/A	N/A
,														ED and Gas 2018
10*21	1821	G	5-26-5	LINDA K TAYLOR AND RAY P MAGEE	TH EXPLORATION LLC	1/8+	951	631	N/A	N/A	N/A	N/A	N/A	N/V Fig. 1
				MENARIE POVALTY LTD	AMERICAN PETROLEUM PARTNERS	1/9+	072	572	41/380 American Petroleum Partners Operating, LLC to TH Exploration, LLC	N/A	N/A	n/a	N/A	Office of Oil and Gas APR 1 7 2018 WW Department of
WV-N	MAR-0287	н	5-26-6	VENABLE ROYALTY, LTD	OPERATING LLC	1/8+	923	572	exploration, LLC	IN/A	IN/A	IN/A	IN/A	11/4
40/1	MAR-0287	н	5-26-6	VENRO, LTD	AMERICAN PETROLEUM PARTNERS OPERATING LLC	1/8+	923	572	41/380 American Petroleum Partners Operating, LLC to TH Exploration, LLC	N/A	N/A	N/A	IN/A	N/A
₩-W	VIAK-0287	 "- -	3-20-0	VENNO, LID	OF LINE LLC	1,0.	323	3/2	Exploration, ELC	11/0		1147		10/2
9539	28		5-26-17	APPALACHIAN BASIN MINERALS, LP	CHEVRON USA INC	1/8+	950	128	41/411 Chevron U.S.A. Inc. to TH Exploration, LLC	N/A	N/A	N/A	N/A	N/A
9539	31		5-26-17	MARCELLUS TX MINERAL PARTNERS ;TD	CHEVRON USA INC	1/8+	950	131	41/411 Chevron U.S.A. Inc. to TH Exploration, LLC	N/A	N/A	N/A	N/A	N/A
9539	30	,	5-26-17	MCCROW ENERGY PARTNERS II LLC	CHEVRON USA INC	1/8+	950	122	41/411 Chevron U.S.A. Inc. to TH Exploration, LLC	N/A	N/A	N/A	N/A	N/A
i														
				PENN MARC RESOURCES II LP	CHEVRON USA INC	1/8+	950	137	41/411 Chevron U.S.A. Inc. to TH Exploration, LLC	N/A	N/A	N/A	N/A	N/A
9539	029		5-26-17	PENN MARC RESOURCES II LP	CHEVRON USA INC	1/07	330	13/	in Exploration, ECC	IVA	II/A	1976	IVA	190
9539	913	<u> </u>	5-26-17	PURPLEBURGH VENTURES LLC	CHEVRON USA INC	1/8+	950	125	41/411 Chevron U.S.A. Inc. to TH Exploration, LLC	N/A	N/A	N/A	N/A	N/A

WW-6A1 Supplement

M	Lease No.	Tags	Parcel	Lessor	Lessee	Royalty	Book	Page	Assignment	Assignment	Assignment	Assignment	Assignment	Assig	nment
020	/-MAR-0287		5-26-17	,	AMERICAN PETROLEUM PARTNERS OPERATING LLC	1/8+	923		41/380 American Petroleum Partners Operating, LLC to TH Exploration, LLC	N/A	N/A	N/A	N/A	N/A	
7	MAIN OLO	·	3-20-27		AMERICAN PETROLEUM PARTNERS	1/04	923		41/380 American Petroleum Partners Operating, LLC to TH	iya	170			Gas	2018
√	V-MAR-0287	ı	5-26-17		OPERATING LLC	1/8+	923			N/A	N/A	N/A	N/A	RECEIVED	PR 17 20
	3927		5-26-17	WILDES MINERAL INTERESTS, LLC	CHEVRON USA INC	1/8+	950	134	41/411 Chevron U.S.A. Inc. to TH Exploration, LLC	N/A	N/A	N/A	N/A	N/A O	A w
10	*22341	,	5-26-15	ROBERT DANIEL AND BONNIE LEE OLIVER	TH EXPLORATION, LLC	1/8+	965	488	N/A	N/A	N/A	N/A	N/A	N/A	

'BOOK O O 4 | PAGE 0 256

ASSIGNMENT AND CONVEYANCE

This Assignment and Conveyance (this "Assignment") is from SWN PRODUCTION COMPANY, LLC, a Texas limited liability company ("Assignor"), to TH Exploration, LLC, a Texas limited liability company ("Assignee"), and is executed on December 18, 2017 (the "Effective Date"). Assignor and Assignee may be referred to herein collectively as the "Parties," or individually as a "Party." Capitalized terms used herein but not otherwise defined herein (including in Section 3.7) shall have the meanings given such terms in that certain Acreage Trade Agreement between the Assignor and the Assignee dated August 24, 2017 (the "Acreage Trade Agreement").

ARTICLE 1 ASSIGNMENT OF ASSETS

- Section 1.1 Assignment. For good and valuable consideration, the receipt and sufficiency of which are hereby acknowledged, Assignor hereby GRANTS, BARGAINS, ASSIGNS, CONVEYS AND TRANSFERS unto Assignee all of Assignor's right, title and interest in and to (i) the oil and gas leases described in more detail on Exhibit A attached hereto (the "Leases") INSOFAR AND ONLY INSOFAR as they cover those lands described on Exhibit A (the "Leasehold Rights") and (ii) any surface use agreements that relate to such Leasehold Rights (collectively with the Leasehold Rights, the "Conveyed Assets").
- TO HAVE AND TO HOLD the Conveyed Assets, together with all and singular the rights, privileges, contracts and appurtenances, in any way appertaining or belonging thereto, unto Assignee, its successors and assigns, forever, subject, to the terms and conditions of this Assignment.
- Section 1.2 <u>Assignment Subject to Acreage Trade Agreement</u>. This Assignment is made in accordance with and is subject to the terms, covenants and conditions contained in that certain Acreage Trade Agreement. In the event of a conflict between the provisions of the Acreage Trade Agreement and this Assignment, the provisions of the Acreage Trade Agreement shall control. The execution and delivery of this Assignment by Assignor, and the execution and acceptance of this Assignment by Assignee, shall not operate to release or impair any surviving rights or obligations of either Party with respect to the other under the Acreage Trade Agreement.

ARTICLE 2 SPECIAL WARRANTY OF TITLE AND DISCLAIMERS

Section 2.1 Special Warranty of Title. Assignor hereby agrees to warrant and defend Defensible Title to the Leases unto Assignee, its successors and assigns, against every Person whomsoever lawfully claiming or to claim the same or any part thereof by, through or under Assignor or any of its Affiliates, but not otherwise.

Section 2.2 <u>Disclaimers of Warranties and Representations</u>.

(a) EXCEPT AS EXPRESSLY REPRESENTED OTHERWISE IN <u>SECTION</u>

<u>VI</u> OF THE ACREAGE TRADE AGREEMENT OR THIS ASSIGNMENT, ASSIGNOR MAKES NO, AND HEREBY EXPRESSLY DISCLAIMS, ANY REPRESENTATION OF Oil and Gas

APR 1 7 2018



47 05 102035

April 13, 2018

WV Department of Environmental Protection Office of Oil & Gas 601 57th Street, SE Charleston, WV 25304 Attention: Laura Adkins

RE: Weller 2HM

Subject: Marshall County Route 80 Road Crossing Letter

Dear Laura:

Tug Hill Operating, LLC (THO) hereby submits this letter as confirmation that THO has obtained the right to drill, extract and produce the minerals under Marshall County Route 80 in the area reflected on the Weller 2HM well plat. THO has conducted a full title search in the relevant Court House to confirm its ownership under said County Routes and is not currently aware of any recorded document that would suggest an ownership other than THO.

If your office has any questions or concerns regarding the contents of this letter, please do not hesitate to contact me directly at 304-376-0111, or by email at amiller@tug-hillop.com.

Sincerely,

Amy Miller

Permit Specialist - Appalachia Region

Cell 304-376-0111

any well

Email: amiller@tug-hillop.com

Office of Oil and Gas

APR 1 7 2018

WV Department of Environmental Protection

Date of Notice Certification: 04/13/2018

STATE OF WEST VIRGINIA DEPARTMENT OF ENVIRONMENTAL PROTECTION, OFFICE OF OIL AND GAS $\frac{\text{NOTICE CERTIFICATION}}{\text{NOTICE CERTIFICATION}}$

API No. 47- 051

District: Franklin Public Road Access: Route 2/2 Quadrangle: New Martinsville 7.5' Generally used farm name: Ula F. Nelson Pursuant to West Virginia Code § 22-6A-7(b), every permit application filed under this section shall be or prescribed by the secretary, shall be verified and shall contain the following information: (14) A certification from it has provided the owners of the surface described in subdivisions (1), (2) and (4), subsection (b), section to information required by subsections (b) and (c), section sixteen of this article; (ii) that the requirement was deem of giving the surface owner notice of entry to survey pursuant to subsection (a), section ten of this article six requirements of subsection (b), section sixteen of this article were waived in writing by the surface owner; a Virginia Code § 22-6A-11(b), the applicant shall tender proof of and certify to the secretary that the notice requirements	on a form as may be om the operator that (i) ten of this article, the ned satisfied as a result ix-a; or (iii) the notice and Pursuant to West
Pursuant to the provisions in West Virginia Code § 22-6A, the Operator has provided the required parties with the below for the tract of land as follows: State: West Virginia County: Marshall District: Franklin Quadrangle: New Martinsville 7.5' Pursuant to West Virginia Code § 22-6A-7(b), every permit application filed under this section shall be oprescribed by the secretary, shall be verified and shall contain the following information: (14) A certification from it has provided the owners of the surface described in subdivisions (1), (2) and (4), subsection (b), section to information required by subsections (b) and (c), section sixteen of this article; (ii) that the requirement was deem of giving the surface owner notice of entry to survey pursuant to subsection (a), section ten of this article six requirements of subsection (b), section sixteen of this article were waived in writing by the surface owner; a Virginia Code § 22-6A-11(b), the applicant shall tender proof of and certify to the secretary that the notice requirements of subsection (b), the applicant shall tender proof of and certify to the secretary that the notice requirements of subsection (a), the surface owner; a virginia Code § 22-6A-11(b), the applicant shall tender proof of and certify to the secretary that the notice requirements of subsection (b), the applicant shall tender proof of and certify to the secretary that the notice requirements of subsection (b), the applicant shall tender proof of and certify to the secretary that the notice requirements of subsection (b), the applicant shall tender proof of and certify to the secretary that the notice requirements of subsection (b), the applicant shall tender proof of and certify to the secretary that the notice requirements of subsection (b), the applicant shall tender proof of and certify to the secretary that the notice requirements of subsection (b).	on a form as may be om the operator that (i) ten of this article, the ned satisfied as a result ix-a; or (iii) the notice and Pursuant to West
State: West Virginia UTM NAD 83 Easting: 516,597.23 County: Marshall Public Road Access: Route 2/2 Quadrangle: New Martinsville 7.5' Generally used farm name: Ula F. Nelson Pursuant to West Virginia Code § 22-6A-7(b), every permit application filed under this section shall be operated by the secretary, shall be verified and shall contain the following information: (14) A certification from it has provided the owners of the surface described in subdivisions (1), (2) and (4), subsection (b), section to information required by subsections (b) and (c), section sixteen of this article; (ii) that the requirement was deem of giving the surface owner notice of entry to survey pursuant to subsection (a), section ten of this article six requirements of subsection (b), section sixteen of this article were waived in writing by the surface owner; a Virginia Code § 22-6A-11(b), the applicant shall tender proof of and certify to the secretary that the notice requirements	om the operator that (i) ten of this article, the ned satisfied as a result ix-a; or (iii) the notice and Pursuant to West
County: Marshall Public Road Access: Route 2/2 Quadrangle: New Martinsville 7.5' Generally used farm name: Ula F. Nelson Pursuant to West Virginia Code § 22-6A-7(b), every permit application filed under this section shall be or prescribed by the secretary, shall be verified and shall contain the following information: (14) A certification from it has provided the owners of the surface described in subdivisions (1), (2) and (4), subsection (b), section to information required by subsections (b) and (c), section sixteen of this article; (ii) that the requirement was deem of giving the surface owner notice of entry to survey pursuant to subsection (a), section ten of this article six requirements of subsection (b), section sixteen of this article were waived in writing by the surface owner; a Virginia Code § 22-6A-11(b), the applicant shall tender proof of and certify to the secretary that the notice requirements	om the operator that (i) ten of this article, the ned satisfied as a result ix-a; or (iii) the notice and Pursuant to West
District: Quadrangle: New Martinsville 7.5' Watershed: Pursuant to West Virginia Code § 22-6A-7(b), every permit application filed under this section shall be or prescribed by the secretary, shall be verified and shall contain the following information: (14) A certification from it has provided the owners of the surface described in subdivisions (1), (2) and (4), subsection (b), section to information required by subsections (b) and (c), section sixteen of this article; (ii) that the requirement was deem of giving the surface owner notice of entry to survey pursuant to subsection (a), section ten of this article six requirements of subsection (b), section sixteen of this article were waived in writing by the surface owner; a Virginia Code § 22-6A-11(b), the applicant shall tender proof of and certify to the secretary that the notice requirements	om the operator that (i) ten of this article, the ned satisfied as a result ix-a; or (iii) the notice and Pursuant to West
Quadrangle: New Martinsville 7.5' Pursuant to West Virginia Code § 22-6A-7(b), every permit application filed under this section shall be or prescribed by the secretary, shall be verified and shall contain the following information: (14) A certification from it has provided the owners of the surface described in subdivisions (1), (2) and (4), subsection (b), section to information required by subsections (b) and (c), section sixteen of this article; (ii) that the requirement was deem of giving the surface owner notice of entry to survey pursuant to subsection (a), section ten of this article six requirements of subsection (b), section sixteen of this article were waived in writing by the surface owner; a Virginia Code § 22-6A-11(b), the applicant shall tender proof of and certify to the secretary that the notice requirements	om the operator that (i) ten of this article, the ned satisfied as a result ix-a; or (iii) the notice and Pursuant to West
Watershed: French Creek (Ohio River) Pursuant to West Virginia Code § 22-6A-7(b), every permit application filed under this section shall be or prescribed by the secretary, shall be verified and shall contain the following information: (14) A certification from it has provided the owners of the surface described in subdivisions (1), (2) and (4), subsection (b), section to information required by subsections (b) and (c), section sixteen of this article; (ii) that the requirement was deem of giving the surface owner notice of entry to survey pursuant to subsection (a), section ten of this article six requirements of subsection (b), section sixteen of this article were waived in writing by the surface owner; a Virginia Code § 22-6A-11(b), the applicant shall tender proof of and certify to the secretary that the notice requirements	om the operator that (i) ten of this article, the ned satisfied as a result ix-a; or (iii) the notice and Pursuant to West
prescribed by the secretary, shall be verified and shall contain the following information: (14) A certification from it has provided the owners of the surface described in subdivisions (1), (2) and (4), subsection (b), section to information required by subsections (b) and (c), section sixteen of this article; (ii) that the requirement was deem of giving the surface owner notice of entry to survey pursuant to subsection (a), section ten of this article six requirements of subsection (b), section sixteen of this article were waived in writing by the surface owner; a Virginia Code § 22-6A-11(b), the applicant shall tender proof of and certify to the secretary that the notice requirements	om the operator that (i) ten of this article, the ned satisfied as a result ix-a; or (iii) the notice and Pursuant to West
of this article have been completed by the applicant.	
Pursuant to West Virginia Code § 22-6A, the Operator has attached proof to this Notice Certification that the Operator has properly served the required parties with the following: *PLEASE CHECK ALL THAT APPLY	OOG OFFICE USE ONLY
l control de la control de	RECEIVED/ NOT REQUIRED
■ 2. NOTICE OF ENTRY FOR PLAT SURVEY or □ NO PLAT SURVEY WAS CONDUCTED □	RECEIVED
	RECEIVED/ NOT REQUIRED
☐ WRITTEN WAIVER BY SURFACE OWNER (PLEASE ATTACH)	and the state of t
■ 4. NOTICE OF PLANNED OPERATION	RECEIVED
5. PUBLIC NOTICE	RECEIVED
6. NOTICE OF APPLICATION	RECEIVED

Required Attachments:

The Operator shall attach to this Notice Certification Form all Notice Forms and Certifications of Notice that have been provided to the required parties and/or any associated written waivers. For the Public Notice, the operator shall attach a copy of the Class II Legal Advertisement with publication date verification or the associated Affidavit of Publication. The attached Notice Forms and Certifications of Notice shall serve as proof that the required parties have been noticed as required under West Virginia Code § 22-6A. Pursuant to West Virginia Code § 22-6A-11(b), the Certification of Notice to the person may be made by affidavit of person and Gas the return receipt card or other postal receipt for certified mailing.

APR 17 2018

WW-6AC (1/12) 47 051 02035

Notary Public

Certification of Notice is hereby given:

THEREFORE, I Amy L. Miller West Virginia Code § 22-6A. I certify that as required under West Virginia Code § 22-6A, I have served the attached copies of the Notice Forms, identified above, to the required parties through personal service, by registered mail or by any method of delivery that requires a receipt or signature confirmation. I certify under penalty of law that I have personally examined and am familiar with the information submitted in this Notice Certification and all attachments, and that based on my inquiry of those individuals immediately responsible for obtaining the information, I believe that the information is true, accurate and complete. I am aware that there are significant penalties for submitting false information, including the possibility of fine and imprisonment.

Well Operator:Tug Hill Operating, LLCAddress:380 Southpointe Boulevard, Plaza II, Suite 200By:Amy L. MillerCanonsburg, PA 15317Its:Permitting Specialist - Appalachia RegionFacsimile:724-338-2030Telephone:724-749-8388Email:amiller@tug-hillop.com

COMMONWEATH OF PENNSYLVANIA

NOTARIAL SEAL
MAUREEN A STEAD
Notary Public
CECIL TWP, WASHINGTON COUNTY
My Commission Expires Jan 28, 2019

Subscribed and sworn before me this 13 day of APRIL 2018

My Commission Expires

Oil and Gas Privacy Notice:

The Office of Oil and Gas processes your personal information, such as name, address and telephone number, as part of our regulatory duties. Your personal information may be disclosed to other State agencies or third parties in the normal course of business or as needed to comply with statutory or regulatory requirements, including Freedom of Information Act requests. Our office will appropriately secure your personal information. If you have any questions about our use or your personal information, please contact DEP's Chief Privacy Officer at deprivacyofficer@wv.gov.

RECEIVED Office of Oil and Gas WW-6A (9-13)

- <i>ا</i> كن - API NO. 47	02035
OPERATOR WELL	
Well Pad Name: Lily	

Noti	ce Time Requirem	ent: notice shall be provide	led no later than	the filing date of permit application.	
	of Notice: 4/10/2018 ce of:	Date Permit Applicat	ion Filed: 4/13/20	18	·
√	PERMIT FOR AN WELL WORK	- :		OVAL FOR THE NIMPOUNDMENT OR PIT	
Deli	very method pursi	ıant to West Virginia Co	de § 22-6A-10(b))	
	PERSONAL	REGISTERED	✓ METHO	D OF DELIVERY THAT REQUIRES A	
	SERVICE	MAIL	RECEIP	T OR SIGNATURE CONFIRMATION	
certification ce	ficate of approval for tered mail or by any ment control plan reconnected from the tribed in the erosion and gas leasehold being tibed in the erosion and the erosion (a) of the surface and the erosion (b) of this section (b) of this article to the erosion of this article to the erosion of this article to the erosion of the	r the construction of an impressed method of delivery that required by section seven of the which the well is or is prong developed by the proposed and sediment control plans are event the tract of land on we cowners of record of the sutract is to be used for the plescribed in section nine of the or water supply source located in the plant of the plant o	oundment or pit a puires a receipt or his article, and the posed to be located well work, if the bubmitted pursuant which the well propriace tract or tract acement, construct his article; (5) An ated within one that animals; and (6 more than three hads, the applicant uant to section eigen holder is not not ator shall also produced water testing as	f the application, the applicant for a permit for any as required by this article shall deliver, by personal signature confirmation, copies of the application, well plat to each of the following persons: (1) The ed; (2) The owners of record of the surface tract of the surface tract is to be used for roads or other land to subsection (c), section seven of this article; (3 posed to be drilled is located [sic] is known to be as overlying the oil and gas leasehold being develoption, enlargement, alteration, repair, removal or any surface owner or water purveyor who is known cousand five hundred feet of the center of the well (5) The operator of any natural gas storage field with tenants in common or other co-owners of interests may serve the documents required upon the personal country of the confidence of the well strictly one, chapter eleven-a of this code. (2) to tice to a landowner, unless the lien holder is the vide the Well Site Safety Plan ("WSSP") to the subsprovided in section 15 of this rule.	Il service or by the erosion and ne owners of record of r tracts overlying the id disturbance as) The coal owner, underlain by one or oped by the proposed abandonment of any to the applicant to pad which is used to ithin which the s described in on described in the Notwithstanding any landowner. W. Va.
	• •			☑ Well Plat Notice is hereby provided to:	
	JRFACE OWNER(e: Ula F. Nelson	(S)		Z COAL OWNER OR LESSEE Name: PPG Industries, Inc.	
	ress: 7101 W. Yale Ave	nue I Init # 3703	•	Address: One PPG Place	
	er, CO 80227	nde, one # 5705	_	Pittsburgh, PA 15272 *See attached list	
	e: Carl L. Coffield, Sr. ar	nd Lana P. Coffield		COAL OPERATOR	
	ress: 970 Allendale Ave				
	, OH 44036	nue	-	Name:	
		(s) (Road and/or Other Dis	- sturbanaa)	Address:	_
_	DREACE OWNER(le: PPG Industries, Inc.	(S) (Road and/of Other Dis		SURFACE OWNER OF WATER WELL	
	ress: One PPG Place	·	-	AND/OR WATER PURVEYOR(s)	
	urgh, PA 15272			Name: Ula F. Nelson	
	e: Ula F. Nelson			Address: 7101 W. Yale Avenue, Unit #3703	·
	ress: 7101 W. Yale Ave	nue Init # 3703	-	Denver, CO 80227	
	er, CO 80227 *See attac		- ;	OPERATOR OF ANY NATURAL GAS STO	ORAGE FIELD
		(s) (Impoundments or Pits)			
				Name:Address:	
IIDFI IIDFI	rece:		-	1 Luci (33.	
			_ 	*Please attach additional forms if necessary	RECEIVED Office of Oil and Gas

APR 17 2018

API NO. 47- 05/- 02035 .
OPERATOR WELL NO. Woller 2HM
Well Pad Name: Lily

Notice is hereby given:

Pursuant to West Virginia Code § 22-6A-10(b), notice is hereby given that the undersigned well operator has applied for a permit for well work or for a certificate of approval for the construction of an impoundment or pit.

This Notice Shall Include:

Pursuant to W. Va. Code § 22-6A-10(b), this notice shall include: (1) copies of the application; (2) the erosion and sediment control plan required by section seven of this article; and (3) the well plat.

Pursuant to W. Va. Code § 22-6A-10(f), this notice shall include: (1) a statement of the time limits for filing written comments: (2) who may file written comments; (3) the name and address of the secretary for the purpose of filing the comments and obtaining additional information; and (4) a statement that the persons may request, at the time of submitting written comments, notice of the permit decision and a list of persons qualified to test water.

Pursuant to W. Va. Code R. § 35-8-5.7.a, the operator shall provide the Well Site Safety Plan to the surface owner and any water purveyor or surface owner subject to notice and water testing as provided in section 15 of this rule.

Pursuant to W. Va. Code R. § 35-8-15.2.c, this notice shall: (1) contain a statement of the surface owner's and water purveyor's right to request sampling and analysis; (2) advise the surface owner and water purveyor of the rebuttable presumption for contamination or deprivation of a fresh water source or supply; advise the surface owner and water purveyor that refusal to allow the operator to conduct a pre-drilling water well test constitutes a method to rebut the presumption of liability; (3) advise the surface owner and water purveyor of his or her independent right to sample and analyze any water supply at his or her own expense; advise the surface owner and water purveyor whether or not the operator will utilize an independent laboratory to analyze any sample; and (4) advise the surface owner and or water purveyor that he or she can obtain from the Chief a list of water testing laboratories in the subject area capable of and qualified to test water supplies in accordance with standard acceptable methods.

Additional information related to horizontal drilling may be obtained from the Secretary, at the WV Department of Environmental Protection headquarters, located at 601 57th Street, SE, Charleston, WV 25304 (304-926-0450) or by visiting www.dep.wv.gov/oil-and-gas/pages/default.aspx.

Well Location Restrictions

Pursuant to W. Va. Code § 22-6A-12, Wells may not be drilled within two hundred fifty feet measured horizontally from any existing water well or developed spring used for human or domestic animal consumption. The center of well pads may not be located within six hundred twenty-five feet of an occupied dwelling structure, or a building two thousand five hundred square feet or larger used to house or shelter dairy cattle or poultry husbandry. This limitation is applicable to those wells, developed springs, dwellings or agricultural buildings that existed on the date a notice to the surface owner of planned entry for surveying or staking as provided in section ten of this article or a notice of intent to drill a horizontal well as provided in subsection (b), section sixteen of this article was provided, whichever occurs first, and to any dwelling under construction prior to that date. This limitation may be waived by written consent of the surface owner transmitted to the department and recorded in the real property records maintained by the clerk of the county commission for the county in which such property is located. Furthermore, the well operator may be granted a variance by the secretary from these distance restrictions upon submission of a plan which identifies the sufficient measures, facilities or practices to be employed during well site construction, drilling and operations. The variance, if granted, shall include terms and conditions the department requires to ensure the safety and protection of affected persons and property. The terms and conditions may include insurance, bonding and indemnification, as well as technical requirements. (b) No well pad may be prepared or well drilled within one hundred feet measured horizontally from any perennial stream, natural or artificial lake, pond or reservoir, or a wetland, or within three hundred feet of a naturally reproducing trout stream. No well pad may be located within one thousand feet of a surface or ground water intake of a public water supply. The distance from the public water supply as identified by the department shall be measured as follows: (1) For a surface water intake on a lake or reservoir, the distance shall be measured from the boundary of the lake or reservoir. (2) For a surface water intake on a flowing stream, the distance shall be measured from a semicircular radius extending upstream of the surface water intake. (3) For a groundwater source, the distance shall be measured from the wellhead or spring. The department may, in its discretion, waive these distance restrictions upon submission of a plan identifying sufficient measures, facilities or practices to be employed during well site construction, drilling and operations to protect the waters of the state. A waiver, if granted, shall impose any permit conditions as the secretary considers necessary. (c) Notwithstanding the foregoing provisions of this section, nothing contained in this section prevents an operator from conducting the activities permitted or authorized by a Clean Water Act Section 404 permit or other approval from the United States Army Corps of Engineers within any waters of the state or within the restricted areas referenced in this section. (d) The well location restrictions set forth in this section shall not apply to any well on a multiple well pad if at least one of the wells was permitted prior to the effective date of this article. (c) The secretary shall, by December 31, 2012, report to the Legislature on the noise, light, dust and volatile organic compounds generated by the drilling of horizontal wells as the Generated well location restrictions regarding occupied dwelling structures pursuant to this section. Upon a finding, if any, by the secretary that the well location restrictions regarding occupied dwelling structures are inadequate or otherwise require alteration to prid 12 7 12 18

API NO. 47- 051- 02035 OPERATOR WELL NO. Weller 2HM Well Pad Name: Lily

examined in the study required by this subsection, the secretary shall have the authority to propose for promulgation legislative rules establishing guidelines and procedures regarding reasonable levels of noise, light, dust and volatile organic compounds relating to drilling horizontal wells, including reasonable means of mitigating such factors, if necessary.

Water Well Testing:

Pursuant to West Virginia Code § 22-6A-10(d), notification shall be made, with respect to surface landowners identified in subsection (b) or water purveyors identified in subdivision (5), subsection (b) of this section, of the opportunity for testing their water well. The operator shall provide an analysis to such surface landowner or water purveyor at their request.

Water Testing Laboratories:

Pursuant to West Virginia Code § 22-6A-10(i), persons entitled to notice pursuant to subsection (b) of this section may contact the department to ascertain the names and locations of water testing laboratories in the subject area capable and qualified to test water supplies in accordance with standard accepted methods. In compiling that list of names the department shall consult with the state Bureau for Public Health and local health departments. A surface owner and water purveyor has an independent right to sample and analyze any water supply at his or her own expense. The laboratory utilized by the operator shall be approved by the agency as being certified and capable of performing sample analyses in accordance with this section.

Rebuttable Presumption for Contamination or Deprivation of a Fresh Water Source or Supply:

W. Va. Code § 22-6A-18 requires that (b) unless rebutted by one of the defenses established in subsection (c) of this section, in any action for contamination or deprivation of a fresh water source or supply within one thousand five hundred feet of the center of the well pad for horizontal well, there is a rebuttable presumption that the drilling and the oil or gas well or either was the proximate cause of the contamination or deprivation of the fresh water source or supply. (c) In order to rebut the presumption of liability established in subsection (b) of this section, the operator must prove by a preponderance of the evidence one of the following defenses: (1) The pollution existed prior to the drilling or alteration activity as determined by a predrilling or prealteration water well test. (2) The landowner or water purveyor refused to allow the operator access to the property to conduct a predrilling or prealteration water well test. (3) The water supply is not within one thousand five hundred feet of the well. (4) The pollution occurred more than six months after completion of drilling or alteration activities. (5) The pollution occurred as the result of some cause other than the drilling or alteration activity. (d) Any operator electing to preserve its defenses under subdivision (1), subsection (c) of this section shall retain the services of an independent certified laboratory to conduct the predrilling or prealteration water well test. A copy of the results of the test shall be submitted to the department and the surface owner or water purveyor in a manner prescribed by the secretary. (e) Any operator shall replace the water supply of an owner of interest in real property who obtains all or part of that owner's supply of water for domestic, agricultural, industrial or other legitimate use from an underground or surface source with a comparable water supply where the secretary determines that the water supply has been affected by contamination, diminution or interruption proximately caused by the oil or gas operation, unless waived in writing by that owner. (f) The secretary may order the operator conducting the oil or gas operation to: (1) Provide an emergency drinking water supply within twenty-four hours; (2) Provide temporary water supply within seventy-two hours; (3) Within thirty days begin activities to establish a permanent water supply or submit a proposal to the secretary outlining the measures and timetables to be used in establishing a permanent supply. The total time in providing a permanent water supply may not exceed two years. If the operator demonstrates that providing a permanent replacement water supply cannot be completed within two years, the secretary may extend the time frame on case-by-case basis; and (4) Pay all reasonable costs incurred by the real property owner in securing a water supply. (g) A person as described in subsection (b) of this section aggrieved under the provisions of subsections (b), (e) or (f) of this section may seek relief in court... (i) Notwithstanding the denial of the operator of responsibility for the damage to the real property owner's water supply or the status of any appeal on determination of liability for the damage to the real property owner's water supply, the operator may not discontinue providing the required water service until authorized to do so by the secretary or a court of competent jurisdiction.

Written Comment:

Pursuant to West Virginia Code § 22-6A-11(a), all persons described in subsection (b), section ten of this article may file written comments with the secretary as to the location or construction of the applicant's proposed well work within thirty days after the application is filed with the secretary. All persons described in West Virginia Code § 22-6A-10(b) may file written comments as to the location or construction of the applicant's proposed well work to the Secretary at:

Chief, Office of Oil and Gas Department of Environmental Protection 601 57th St. SE Charleston, WV 25304 (304) 926-0450

Such persons may request, at the time of submitting written comments, notice of the permit decision and a list of persons qualified to test water. NOTE: YOU ARE NOT REQUIRED TO FILE ANY COMMENT.

RECEIVED
Office of Oil and Gas

API NO. 47-05/ - 02035
OPERATOR WELL NO. Weller 2HM
Well Pad Name: Lily

Time Limits and Methods for Filing Comments.

The law requires these materials to be served on or before the date the operator files its Application. You have THIRTY (30) DAYS after the filing date to file your comments. Comments must be filed in person or received in the mail by the Chief's office by the time stated above. You may call the Chief's office to be sure of the date. Check with your postmaster to ensure adequate delivery time or to arrange special expedited handling. If you have been contacted by the well operator and you have signed a "voluntary statement of no objection" to the planned work described in these materials, then the permit may be issued at any time.

Pursuant to West Virginia Code § 22-6A-11(c)(2), Any objections of the affected coal operators and coal seam owners and lessees shall be addressed through the processes and procedures that exist under sections fifteen, seventeen and forty, article six of this chapter, as applicable and as incorporated into this article by section five of this article. The written comments filed by the parties entitled to notice under subdivisions (1), (2), (4), (5) and (6), subsection (b), section ten of this article shall be considered by the secretary in the permit issuance process, but the parties are not entitled to participate in the processes and proceedings that exist under sections fifteen, seventeen or forty, article six of this chapter, as applicable and as incorporated into this article by section five of this article.

Comment Requirements

Your comments must be in writing and include your name, address and telephone number, the well operator's name and well number and the approximate location of the proposed well site including district and county from the application. You may add other documents, such as sketches, maps or photographs to support your comments.

Disclaimer: All comments received will be placed on our web site http://www.dep.wv.gov/oil-and-gas/Horizontal-Permits/Pages/default.aspx and the applicant will automatically be forwarded an email notice that such comments have been submitted. The applicant will be expected to provide a response to comments submitted by any surface owner, water purveyor or natural gas storage operator noticed within the application.

Permit Denial or Condition

The Chief has the power to deny or condition a well work permit. Pursuant to West Virginia Code § 22-6A-8(d), the permit may not be issued or be conditioned, including conditions with respect to the location of the well and access roads prior to issuance if the director determines that:

- (1) The proposed well work will constitute a hazard to the safety of persons;
- (2) The plan for soil erosion and sediment control is not adequate or effective;
- (3) Damage would occur to publicly owned lands or resources; or
- (4) The proposed well work fails to protect fresh water sources or supplies.

A permit may also be denied under West Virginia Code § 22-6A-7(k), the secretary shall deny the issuance of a permit if the secretary determines that the applicant has committed a substantial violation of a previously issued permit for a horizontal well, including the applicable erosion and sediment control plan associated with the previously issued permit, or a substantial violation of one or more of the rules promulgated under this article, and in each instance has failed to abate or seek review of the violation within the time prescribed by the secretary pursuant to the provisions of subdivisions (1) and (2), subsection (a), section five of this article and the rules promulgated hereunder, which time may not be unreasonable.

Pursuant to West Virginia Code § 22-6A-10(g), any person entitled to submit written comments to the secretary pursuant to subsection (a), section eleven of this article, shall also be entitled to receive from the secretary a copy of the permit as issued or a copy of the order modifying or denying the permit if the person requests receipt of them as a part of the written comments submitted concerning the permit application. Such persons may request, at the time of submitting written comments, notice of the permit decision and a list of persons qualified to test water.

RECEIVED Office of Oil and Gas

APR 17 2018

WW-6A (8-13)

API NO. 47-057 - 02035 OPERATOR WELL NO. Weller 2HM Well Pad Name: Lily

Notice is hereby given by:

Well Operator: Tug Hill Operating, LLC

Telephone: 724-749-8388

Email: amiller@tug-hillcp.com

Address: 380 Southpointe Boulevard, Plaza II, Suite 200

Canonsburg, PA 15317

Facsimile: 724-338-2030

Oil and Gas Privacy Notice:

The Office of Oil and Gas processes your personal information, such as name, address and telephone number, as part of our regulatory duties. Your personal information may be disclosed to other State agencies or third parties in the normal course of business or as needed to comply with statutory or regulatory requirements, including Freedom of Information Act requests. Our office will appropriately secure your personal information. If you have any questions about our use or your personal information, please contact DEP's Chief Privacy Officer at depprivacyofficer@wv.gov.

COMMONWEALTH OF PENNSYLVANIA

Stulle

NOTARIAL SEAL MAUREEN A STEAD Notary Public CECIL TWP, WASHINGTON COUNTY My Commission Expires Jan 28, 2019 Subscribed and sworn before me this 10 day of APRIL 2018

Notary Public

My Commission Expires

RECEIVED Office of Oil and Gas

APR 17 2018

WW-6A Notice of Application Attachment

Weller 2HM

Surface Owner(s) Access Road

PPG Industries, LLC One PPG Place Pittsburgh, PA 15272

Coal Owner or Lessee (Well Pad)

Appalachian Power Company P.O. Box 16428 Columbus, OH 43216-6428

Betty Knowles 1230 Elm Street Mountain Home, ID 83647

William L. Litman 15 Linden Avenue Wheeling, WV 26003

Vicki Lynn Wood 1204 Center Street Moundsville, WV 26041

Aaron D. Litman 67 Olive Street Moundsville, WV 26041

Klova Morris 1681 Rivermont Road Columbus, OH 43223

Reva Junne Icard 319 7th Street Moundsville, WV 26041

Professional Land Resources, LLC P.O. Box 965 Dellslow, WV 26531

> RECEIVED Office of Oil and Gas

> > APR 17 2018

WW-6A

Supplement Pg. 1A

Tug Hill Operating, LLC 380 Southpointe BLVD, Suite 200 Canonsburg, PA 15317

WATER WELL REPORT

Well: WELLER No. 2HM

District: Franklin County: Marshall State: WV

There appears to be one (1) possible water source within 2,000 feet of the above referenced well location.

Topo spot #1	
TM 28 Par.6	
Ula F. Nelson	
303-502-7711(C)	
7101 W. Yale Ave.	
Unit #3703	
Denver, CO 80227	

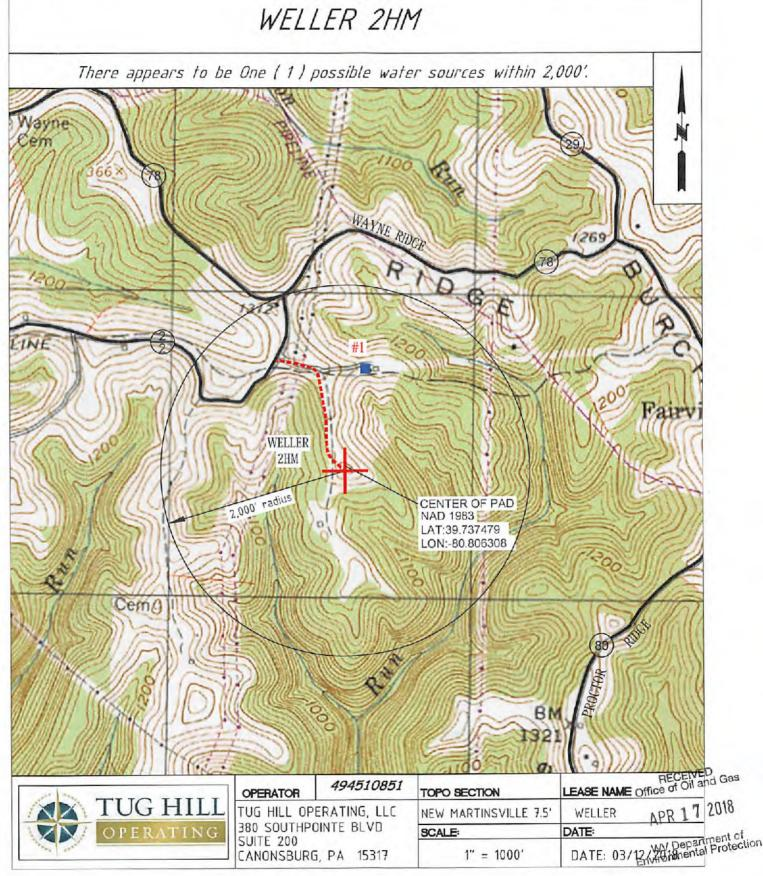
RECEIVED
Office of Oil and Gas

APR 17 2018

WW-6A

PROPOSED WELLER 2HM

SUPPLEMENT PG 1



STATE OF WEST VIRGINIA 47 0 5 1 0 2 0 3 5 DEPARTMENT OF ENVIRONMENTAL PROTECTION, OFFICE OF OIL AND GAS

DEPARTMENT OF ENVIRONMENTAL PROTECTION, OFFICE OF OIL AND GAS <u>NOTICE OF ENTRY FOR PLAT SURVEY</u>

PERSON SERVICE Pursuant to W on to the surfa but no more the beneath such to owner of mine and Sediment Secretary, white enable the surfa Notice is here SURFAC Name: Ula F. Ne Address: P.O. I Denve Name: Carl L. Co Address: 970 A Akron Name: PPG Inde Address: One I Fittst	hod pursuant to West Virginal REGISTERE MAIL Test Virginia Code § 22-6A-11 are tract to conduct any plat shan forty-five days prior to surfact that has filed a declaration and the status in Control Manual and the status ich statement shall include conface owner to obtain copies for the provided to: TE OWNER(s) Plesch (Pad and Access Road) Box 27439 Intelid, Sr. and Lana R. Coffield (Pad and Access Road)	METHOD OF RECEIPT OR RECEIPT OR O(a), Prior to filing a permit priveys required pursuant to the entry to: (1) The surface on pursuant to section thirty-the county tax records. The test and rules related to oil a nitact information, including om the secretary. Name Add	OF DELIVERY THAT REQUIRES A R SIGNATURE CONFIRMATION it application, the operator shall provide notice of planned entry to this article. Such notice shall be provided at least seven days to owner of such tract; (2) to any owner or lessee of coal seams ty-six, article six, chapter twenty-two of this code; and (3) any the notice shall include a statement that copies of the state Erosic and gas exploration and production may be obtained from the the address for a web page on the Secretary's web site, to COAL OWNER OR LESSEE The coal owner of such tract; (2) to any owner or lessee of coal seams the notice shall include a statement that copies of the state Erosic and gas exploration and production may be obtained from the the address for a web page on the Secretary's web site, to COAL OWNER OR LESSEE The coal coal seams the coal seams
PERSON SERVICE Pursuant to W on to the surfa but no more the beneath such to owner of mine and Sediment Secretary, white enable the surfa Notice is here SURFAC Name: Ula F. Ne Address: P.O. I Denve Name: Carl L. Co Address: 970 A Akron Name: PPG Inde Address: One I Fittst	REGISTERE MAIL Test Virginia Code § 22-6A-11 Test virginia C	METHOD OF RECEIPT OR RECEIPT OR O(a), Prior to filing a permit priveys required pursuant to the entry to: (1) The surface on pursuant to section thirty-the county tax records. The test and rules related to oil a nitact information, including om the secretary. Name Add	R SIGNATURE CONFIRMATION it application, the operator shall provide notice of planned entry to this article. Such notice shall be provided at least seven days to owner of such tract; (2) to any owner or lessee of coal seams ty-six, article six, chapter twenty-two of this code; and (3) any the notice shall include a statement that copies of the state Erosic and gas exploration and production may be obtained from the the address for a web page on the Secretary's web site, to COAL OWNER OR LESSEE The Coal owner or lesses attached list Idress:
SERVICE Pursuant to W on to the surfa but no more the beneath such to owner of mine and Sediment Secretary, whi enable the surfa Notice is here SURFAC Name: Ula F. Ne Address: P.O. 1 Denve Name: Carl L. Co Address: 970 A Akron Name: PPG Indi Address: One i Fittst	dest Virginia Code § 22-6A-1st cet tract to conduct any plat is the tract to conduct any plat is the tract that has filed a declaration of the tract that has filed a declaration of the tract in Control Manual and the statution of the statement shall include conface owner to obtain copies for the traction of the tract	RECEIPT OR O(a), Prior to filing a permit priveys required pursuant to the entry to: (1) The surface on pursuant to section thirty- the county tax records. The tes and rules related to oil a intact information, including om the secretary. Nam Add ss Road)	R SIGNATURE CONFIRMATION it application, the operator shall provide notice of planned entry to this article. Such notice shall be provided at least seven days to owner of such tract; (2) to any owner or lessee of coal seams ty-six, article six, chapter twenty-two of this code; and (3) any the notice shall include a statement that copies of the state Erosic and gas exploration and production may be obtained from the the address for a web page on the Secretary's web site, to COAL OWNER OR LESSEE The Coal owner or lesses attached list Idress:
SERVICE Pursuant to W on to the surfa but no more the beneath such to owner of mine and Sediment Secretary, whi enable the surfa Notice is here SURFAC Name: Ula F. Ne Address: P.O. 1 Denve Name: Carl L. Co Address: 970 A Akron Name: PPG Indi Address: One i Fittst	dest Virginia Code § 22-6A-1st cet tract to conduct any plat is the tract to conduct any plat is the tract that has filed a declaration of the tract that has filed a declaration of the tract in Control Manual and the statution of the statement shall include conface owner to obtain copies for the traction of the tract	RECEIPT OR O(a), Prior to filing a permit priveys required pursuant to the entry to: (1) The surface on pursuant to section thirty- the county tax records. The tes and rules related to oil a intact information, including om the secretary. Nam Add ss Road)	R SIGNATURE CONFIRMATION it application, the operator shall provide notice of planned entry to this article. Such notice shall be provided at least seven days to owner of such tract; (2) to any owner or lessee of coal seams ty-six, article six, chapter twenty-two of this code; and (3) any the notice shall include a statement that copies of the state Erosic and gas exploration and production may be obtained from the the address for a web page on the Secretary's web site, to COAL OWNER OR LESSEE The Coal owner or lesses attached list Idress:
Pursuant to Won to the surfabut no more the beneath such towner of mine and Sediment Secretary, while enable the surfable the surfable the surfable the surfable the SURFAC Name: Ula F. Ne Address: P.O. Denve Name: Carl L. Co Address: 970 A Akron Name: PPG India Address: One in Fittst	est Virginia Code § 22-6A-10 the tract to conduct any plat so that forty-five days prior to subtract that has filed a declaration control Manual and the statutich statement shall include conface owner to obtain copies for the provided to: EE OWNER(s) The Code of the conduction of the conduction of the conduction of the code of	O(a), Prior to filing a permit urveys required pursuant to che entry to: (1) The surface on pursuant to section thirty-the county tax records. The test and rules related to oil a natact information, including om the secretary. Name Add	it application, the operator shall provide notice of planned entry of this article. Such notice shall be provided at least seven days to owner of such tract; (2) to any owner or lessee of coal seams y-six, article six, chapter twenty-two of this code; and (3) any the notice shall include a statement that copies of the state Erosic and gas exploration and production may be obtained from the age the address for a web page on the Secretary's web site, to COAL OWNER OR LESSEE The coal coal seams of the state of the state and gas exploration and production may be obtained from the age the address for a web page on the Secretary's web site, to
on to the surfactor of more the beneath such to be eneath such to where of mine and Sediment Secretary, which is surfactor of the surfactor of	the tract to conduct any plat so that forty-five days prior to subtract that has filed a declaration of the control Manual and the statution of the statement shall include conface owner to obtain copies for the provided to: DE OWNER(s) Delson (Pad and Access Road) Description of the confield (Pad and Access Milendale Avenue)	reveys required pursuant to chentry to: (1) The surface on pursuant to section thirty-the county tax records. The tes and rules related to oil a ntact information, including om the secretary. Nam Add	this article. Such notice shall be provided at least seven days e owner of such tract; (2) to any owner or lessee of coal seams y-six, article six, chapter twenty-two of this code; and (3) any see notice shall include a statement that copies of the state Erosic and gas exploration and production may be obtained from the ag the address for a web page on the Secretary's web site, to COAL OWNER OR LESSEE me: 'See attached list Idress:
SURFAC Name: Ula F. Ne Address: P.O. I Denve Name: Carl L. Co Address: 970 A Akron Name: PPG Inde Address: One I Fittst	CE OWNER(s) elscn (Pad and Access Road) Box 27439 er, CO 80227 efficiel, Sr. and Lana R. Coffield (Pad and Access)	Nam Add	me: 'See attached list dress;
Name: Ula F. Ne Address: P.O. I Denve Name: Carl L. Co Address: 970 A Akron Name: PPG Indi Address: One i Fittst	elson (Pad and Access Road) Box 27439 er, CO 80227 efficid, Sr. and Lana R. Coffield (Pad and Acce Allendale Avenue	Nam Add	me: 'See attached list dress;
Address: P.O. I Denve Name: Carl L. Co Address: 970 A Akron Name: PPG Indi Address: One I Pittst	Box 27439 er, CO 80227 offield, Sr. and Lana R. Coffield (Pad and Acce Allendale Avenue	Add	dress:
Address: P.O. I Denve Name: Carl L. Co Address: 970 A Akron Name: PPG Indi Address: One I Pittst	Box 27439 er, CO 80227 offield, Sr. and Lana R. Coffield (Pad and Acce Allendale Avenue	ss Road)	
Name: Carl L. Co Address: 970 A Akron Name: PPG Indi Address: One i Pittst	offield, Sr. and Lana R. Coffield (Pad and Acco Allendale Avenue		MINERAL OWNER(s)
Address: 970 A Akron Name: PPG Indi Address: One I Fitts Notice is her	Allendale Avenue		MINERAL OWNER(s)
Akron Name: PPG Indi Address: One I Pittst			MINERAL OWNER(s)
Name: PPG Indi Address: One is her	n, OH 44036		
Address: One I		Nan	me; "See attached list
Notice is her	ustries, Inc. (Access Road)	Add	ldress:
Notice is her	PPG Place		
Notice is her	burgh, PA 15272	*plea	ease attach additional forms if necessary
Pursuant to W a plat survey o State: County: District:	reby given: /est Virginia Code § 22-6A-1 on the tract of land as follows West Virginia Marshall Franklin	: Approx	n that the undersigned well operator is planning entry to conduct ox. Latitude & Longitude: 2 Road Access: 2 Road Access: 39.7374506; -80.8064532 Wells Hill Road - County Route 2//2 HUC-10: French Creek - Chio River
Quadrangle:	New Martinsville 7.5'	70-232-330	ally used farm name: Nelson, Ula F.
Copies of the may be obtain Charleston, W	state Erosion and Sediment C	Control Manual and the statu WV Department of Enviror Copies of such documents of	tutes and rules related to oil and gas exploration and production commental Protection headquarters, located at 601 57 th Street, SE or additional information related to horizontal drilling may be
Notice is he	reby given by:		
Well Operato		Addr	dress: 380 Southpointe Boulevard, Plaza II, Suite 200
Telephone:	The state of the s		Canonisburg, PA 15317
Email:	724-749-8388 amiller@tug-hillop.com	Face	simile: 724-338-2030

The Office of Oil and Gas processes your personal information, such as name, address and telephone number, as part of our regulatory duties. Your personal information may be disclosed to other State agencies or third parties in the normal course of business preparents needed to comply with statutory or regulatory requirements, including Freedom of Information Act requests. Office and Gas appropriately secure your personal information. If you have any questions about our use or your personal information, please contact DEP's Chief Privacy Officer at depprivacyofficer@wv.gov.

APR 17 2018

STATE OF WEST VIRGINIA DEPARTMENT OF ENVIRONMENTAL PROTECTION, OFFICE OF OIL AND GAS NOTICE OF ENTRY FOR PLAT SURVEY

Notice Time entry	Requirement:	Notice shall be prov	ided at least SEVEN (7) day	s but no more than	n FORTY-FIVE (45) days prior to
Date of Noti	ce: 12/19/2017	Date of Plan	nned Entry: 12/26/2017		
Delivery me	thod pursuant	to West Virginia C	ode § 22-6A-10a		
☐ PERSO	NAL 🗆	REGISTERED	■ METHOD OF DEL	IVERY THAT RE	EQUIRES A
SERVIC	Œ	MAIL	RECEIPT OR SIGN	ATURE CONFIR	MATION
on to the surf but no more to beneath such owner of mir and Sedimen Secretary, when enable the su	Pace tract to condition forty-five distract that has file arrals underlying the Control Manualich statement signature owner to control to control cont	duct any plat surveys lays prior to such en- led a declaration pur g such tract in the co al and the statutes an hall include contact obtain copies from the	s required pursuant to this are try to: (1) The surface owner suant to section thirty-six, are unty tax records. The notice of rules related to oil and gas information, including the ac-	ticle. Such notice s of such tract; (2) ticle six, chapter t e shall include a sta exploration and p	shall provide notice of planned entry shall be provided at least seven days to any owner or lessee of coal seams wenty-two of this code; and (3) any atement that copies of the state Erosion roduction may be obtained from the age on the Secretary's web site, to
_	eby provided t		■ COAL	OWNER OR LE	COLE
	CE OWNER(s)				SSEE
Address: P.O	Nelson (Pad and Acces	ss Road)	Name: *See Address:	e attached list	
	er, CO 80227		Address:		
		Coffield (Pad and Access Road)	-		
	Allendale Avenue			RAL OWNER(s)	
	on, OH 44036		Name: 'Se	The second secon	
Name: PPG In	dustries, Inc. (Access I	Road)	_ Address:	and the second	
Address: One			_ ruuress.		
The state of the s	sburgh, PA 15272		*please attacl	additional forms if ne	cessary
Pursuant to V a plat survey State: County: District:	on the tract of I West Virginia Marshall Franklin	and as follows:	Approx. Latite Public Road A Watershed:	ude & Longitude: Access:	operator is planning entry to conduct 39.7374506; -80.8064532 Wells Hill Road - County Route 2/2 HUC-10: French Creek - Ohio River
Quadrangle:	New Martinsville 7.5	5'	Generally use	d farm name:	Nelson, Ula F.
may be obtain Charleston, Vobtained from	ned from the Se NV 25304 (304 in the Secretary lereby given by	cretary, at the WV I -926-0450). Copies by visiting <u>www.der</u> 7:	Department of Environmenta	l Protection headq ional information r lefault.aspx.	il and gas exploration and production uarters, located at 601 57 th Street, SE, related to horizontal drilling may be
Telephone:	724-749-8388			Canonsburg, PA 1531	
Email:	amiller@tug-hillo	on com	Facsimile:	724-338-2030	
e consession			10000000		

Oil and Gas Privacy Notice:

The Office of Oil and Gas processes your personal information, such as name, address and telephone number, as part of our regulatory duties. Your personal information may be disclosed to other State agencies or third parties in the normal course of business or as needed to comply with statutory or regulatory requirements, including Freedom of Information Act requests. Our personal information Gas appropriately secure your personal information. If you have any questions about our use or your personal information. Officers contact DEP's Chief Privacy Officer at depprivacyofficer@wv.gov.

WW-6A3 Attachment

Weller 2HM

Mineral Owner (s) Well Pad

Ula F. Nelson P.O. Box 27439 Denver, CO 80227

Betty Knowles 1230 Elm Street Mountain Home, ID 83647

William L. Litman 15 Linden Avenue Wheeling, WV 26003

Vicki Lynn Wood 1204 Center Street Moundsville, WV 26041

Coal Owner or Lessee(s) Well Pad

Appalachian Power Company P.O. Box 16428 Columbus, OH 43216-6428

Ula F. Nelson P.O. Box 27439 Denver, CO 80227

Betty Knowles 1230 Elm Street Mountain Home, ID 83647

William L. Litman 15 Linden Avenue Wheeling, WV 26003

Vicki Lynn Wood 1204 Center Street Moundsville, WV 26041 Aaron D. Litman 67 Olive Street Moundsville, WV 26041

Reva June Icard 379 7th Street Moundsville, WV 26041

Klova Ann Morris 1681 Rivermont Road Columbus, OH 43223

Professional Land Resources, LLC P.O. Box 965 Dellslow, WV 26531

Aaron D. Litman 67 Olive Street Moundsville, WV 26041

Reva June Icard 379 7th Street Moundsville, WV 26041

Klova Ann Morris 1581 Wyandotte Road Columbus, OH 43212

Professional Land Resources, LLC P.O. Box 965 Dellslow, WV 26531

> RECEIVED Office of Oil and Gas

> > APR 17 2018

47 05 102035

STATE OF WEST VIRGINIA DEPARTMENT OF ENVIRONMENTAL PROTECTION, OFFICE OF OIL AND GAS NOTICE OF PLANNED OPERATION

Notice Time Date of Notic	Requirement: notice shall be pro ee: 04/10/2018 Date Po	vided no later than the termit Application Filed			application.
Delivery met	hod pursuant to West Virginia	Code § 22-6A-16(c)			
■ CERTI	FIED MAIL	☐ HAND			
	RN RECEIPT REQUESTED	DELIVERY			
			7.0	1 - 6 - 2	
return receipt the planned of required to be drilling of a lid damages to the (d) The notice of notice.	requested or hand delivery, give operation. The notice required by provided by subsection (b), section record well; and (3) A propose surface affected by oil and gas of	the surface owner whosey this subsection shall on ten of this article to seed surface use and comperations to the extent e given to the surface or	e land includ a surfampensa the dan	will be used fo e: (1) A copy ce owner whose ation agreement mages are comp	cation, an operator shall, by certified mail or the drilling of a horizontal well notice of of this code section; (2) The information is land will be used in conjunction with the treatment containing an offer of compensation for bensable under article six-b of this chapter, sted in the records of the sheriff at the time
Notice is her	s listed in the records of the sherif	Tat the time of notice):			
Name: Ula F. N	elson	N	ame: C	arl L. Coffield, Sr. and	d Lana R. Coffield
	Yale Avenue, Unit # 3703			: 970 Allendale Aver	
Denver, CO 802:			Akron, OH	1 44036	
State: County:	the surface owner's land for the p West Virginia Marshall	UTM N	NAD 8	Easting: Northing:	516,597.23 4,398,622,55
District:	Franklin	Public			Route 2/2
Quadrangle:	New Martinsville 7.5'	Genera	lly use	d farm name:	Ula F. Nelson
Watershed:	Fish Creek (Ohlo River)				
Pursuant to V to be provide horizontal we surface affect information to	ed by W. Va. Code § 22-6A-10(ell; and (3) A proposed surface us ted by oil and gas operations to te related to horizontal drilling may located at 601 57th Street, SE,	 b) to a surface owner be and compensation age the extent the damages be obtained from the 	whose reemer are co Secret	land will be untended to the containing are compensable under arv, at the WV	code section; (2) The information required used in conjunction with the drilling of a noffer of compensation for damages to the der article six-b of this chapter. Additional Department of Environmental Protection or by visiting www.dep.wv.gov/oil-and-
W. II 6		Addı	racet	nnn n	Ularand Plana II Suita 200
Well Operato	10 10 10 10 10 10 10 10 10 10 10 10 10 1	Addi	CSS.		oulevard, Plaza II, Suite 300
Telephone:	724-749-8388	Face	imile:	Canonsburg, PA 15	5317
Email:	amiller@tug-hillop.com	racs	mille.	724-338-2030	
The Office o	Privacy Notice: f Oil and Gas processes your pers personal information may be dis	onal information, such a sclosed to other State a	as nam	e, address and les or third parti	telephone number, as part of our regulatory ies in the normal course of business or as

needed to comply with statutory or regulatory requirements, including Freedom of Information Act requests. Our office will appropriately secure your personal information. If you have any questions about our use or your personal information, please contact

DEP's Chief Privacy Officer at depprivacyofficer@wv.gov.

RECEIVED Office of Oil and Gas

APR 1 7 2018



4705 102035

WEST VIRGINIA DEPARTMENT OF TRANSPORTATION

Division of Highways

1900 Kanawha Boulevard East • Building Five • Room 110 Charleston, West Virginia 25305-0430 • (304) 558-3505

Thomas J. Smith, P. E. Secretary of Transportation/ Commissioner of Highways

December 7, 2017

James A. Martin, Chief Office of Oil and Gas Department of Environmental Protection 601 57th Street, SE Charleston, WV 25304

Subject: DOH Permits for the Lily Well Pad, Marshall County

Weller 2HM Well Site

Dear Mr. Martin,

Jim Justice

Governor

This well site will be accessed from Permit #06-2012-0131 transferred to Tug Hill Operating for access to the State Road for a well site located off of Marshall County Route 2/2 SLS.

The operator has signed a DISTRICT WIDE OIL AND GAS ROAD MAINTENANCE BONDING AGREEMENT and provided the required Bond. This operator is currently in compliance with the DOH OIL AND GAS POLICY dated January 3, 2012.

Very Truly Yours,

Gary K. Clayton, P.E.

Dary K. Clayton

Regional Maintenance Engineer Central Office O&G Coordinator

Jonathan White Cc: Tug Hill Operating CH, OM, D-6

File

RECEIVED
Office of Oil ar.d Gas

APR 17 2018



PLANNED ADDITIVES TO BE USED IN FRACTURING OR STIMULATION

Well No. Weller 2HM

PRODUCT NAME:

CHEMICAL DESCRIPTION: PRODUCT USE:

HAZARDOUS COMPONENT:

GBW-20C

Hemicellulase Breaker

Breaker - Water

None

ALPHA 1427

Biocide

Glutaraldehyde - CAS#000111-30-8

Quaternary ammonium chloride

CAS# 007173-51-5

Alky dimethyl benzyl ammonium Chloride (C12-16) - CAS#068424-85-1

Ethanol - CAS# 000064-17-5 Water - CAS# 007732-18-5

FRAC SAND

Silica Sand (various Mesh

Proppant

Crystalline silica (quartz)

CAS# 14808-60-7

S-8C, Sand

Silica Sand (100 mesh)

sizes)

Sand

Silica - CAS# 14808-60-7

GW-3LDF

Gellant - Water

Petroleum Distillate Blend - Proprietary,

(Not Associated with Diesel Fuel) Guar gum - CAS# 009000-30-0

FRW-18

Friction Reducer

Hydrotreated light distillate

CAS# 064742-47-8

Scaletrol

Scale Inhibitor

Ethylene glycol – CAS# 000107-21-1

Diethylene glycol - CAS# 000111-46-6

RECEIVED Office of Oil and Gas

APR 1 7 2018



ACCEPTED AS-BUILT WVDEP 000

3/19/2018

Erosion and Se Site Design, C

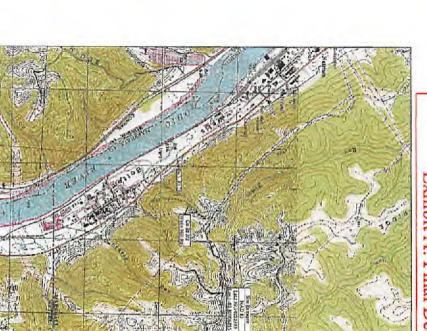
Tug H

Franl Mars Lily

Exhibit A: Final Des

Haynes Run - (

Longitudi Latitude



Φ

φ



Site Loca	ations (NAD 27)	
cliga	Latitude (DD)	Longitude (DD
AMERICA	39.74044704	-80.52925365
Well Pad	39.73,356.29	-80,806,51007

Gentebrital Engineer
American Geolesh, Inc.
Kanti Petal
304-340-4277 Off


Zackery Soumerfield 3043344987 Off

*1,000 of a surface or ground water intake to a public water supply.

btain an Encroachment Permit (Form MM-I) ant of Transportation, Division of Highways, encement of any construction activities

The WV Mines Website was consulted. Previous (Current) mi activities are not within the AOI.

WVDEP Website files show that there are we and/or abundoned gas wells within the AOI





and Delineations as provided by Allater Seriogy dated Descender 5, 2017

φ

Φ

Constitut White - Regulatory Analyst 724-415-2000 Off. 304-689-7676 Cell Tag Hill Operating Project Contacts

Entreth Kelly 304-338-6965 Off. John P. See 394-442-0220 Off.

Surrey and Enginee

IT'S THE LAW

Call before you dig

