

AML PROJECTS FOR 2023

Joe Saunders: AML Director

Steve Chapman: Project Lead

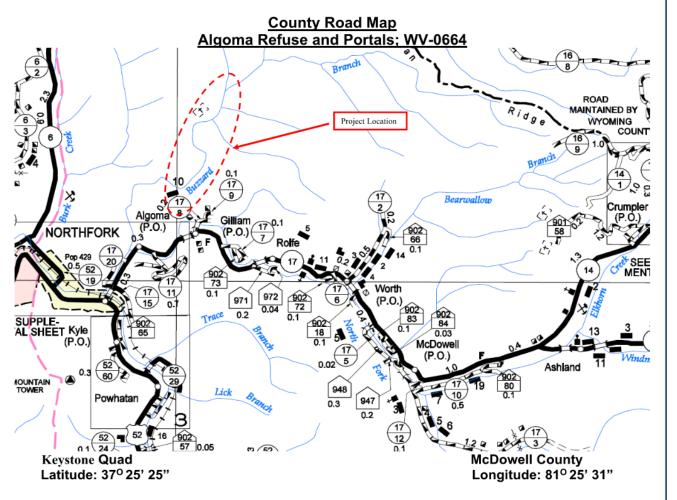
- Algoma Refuse and Portals
- Greenbrier Hollow Refuse (Phase II)
- Drews Creek Dangerous Impoundment
- Crany Mine Dump (Phase II)

Scott Browning: Project Lead

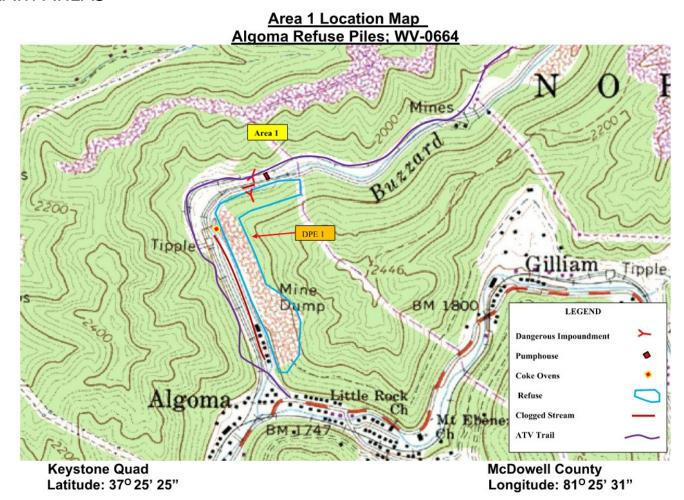
- Gilliam Refuse Pile
- Crumpler (Scott) Draining Portal
- Indian Creek (Dillon) Portals

ALGOMA REFUSE AND PORTALS

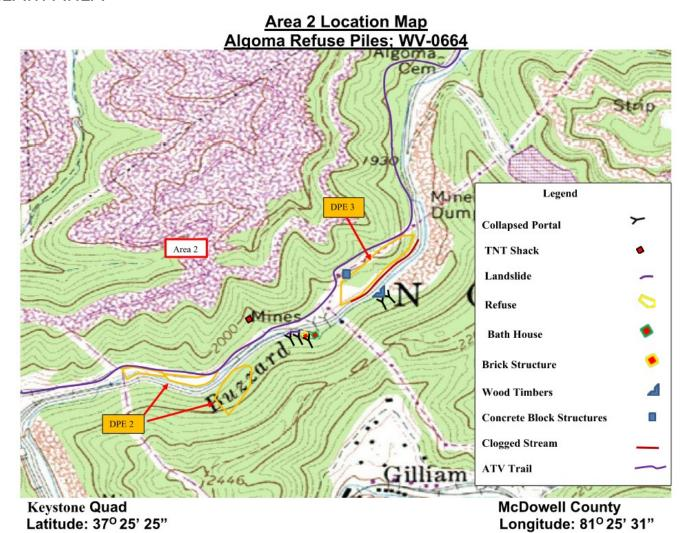
- LOCATED NEAR THE TOWN OF ALGOMA IN MCDOWELL COUNTY
- HAS A BUDGET OF \$6.1M
- BROKEN UP INTO 4 MAJOR AREAS



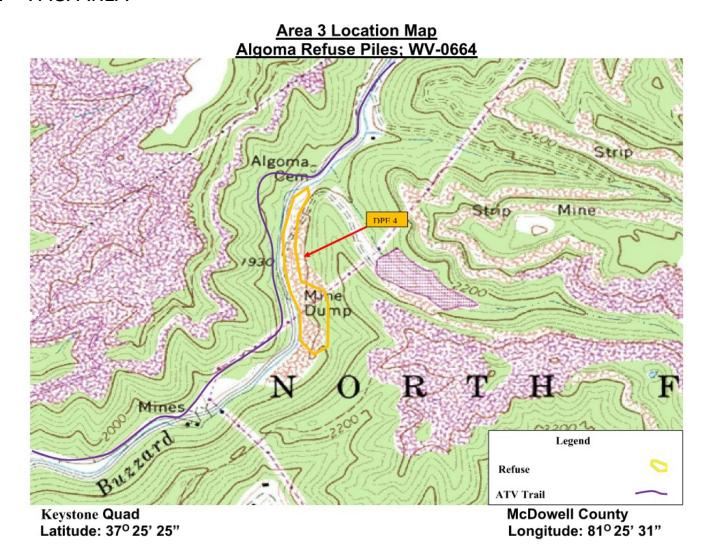
- 2 HEAVILY DRAINING DANGEROUS IMPOUNDMENTS
- 1 DANGEROUS STRUCTURE (PUMPHOUSE)
- 1 REFUSE PILE 16AC AREA
- 2 CLOGGED STREAM AREAS



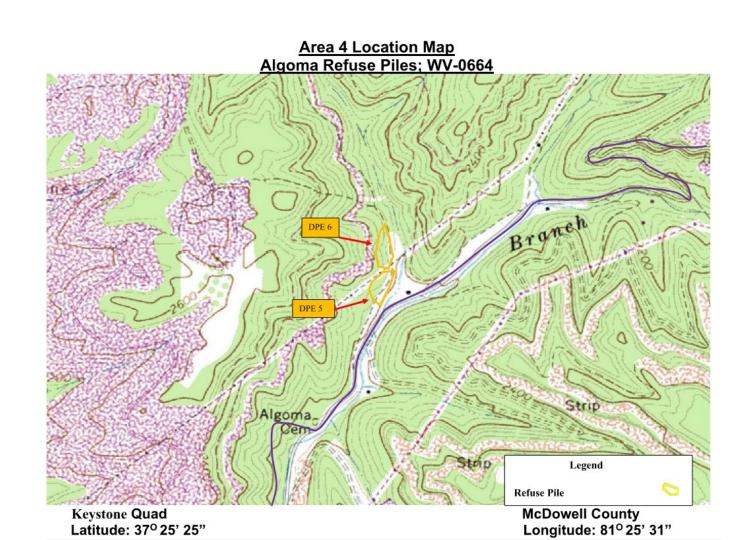
- 3 OPEN PORTALS 1 DRAINING 2 DRY
- 4 STRUCTURES NEEDING TORN DOWN
- 2 REFUSE PILES 5 AC. AREA
- 1 CLOGGED STREAM AREA



- 3 OPEN PORTALS 1 DRAINING 2 DRY
- 4 STRUCTURES NEEDING TORN DOWN
- 1 REFUSE PILE 7AC. AREA

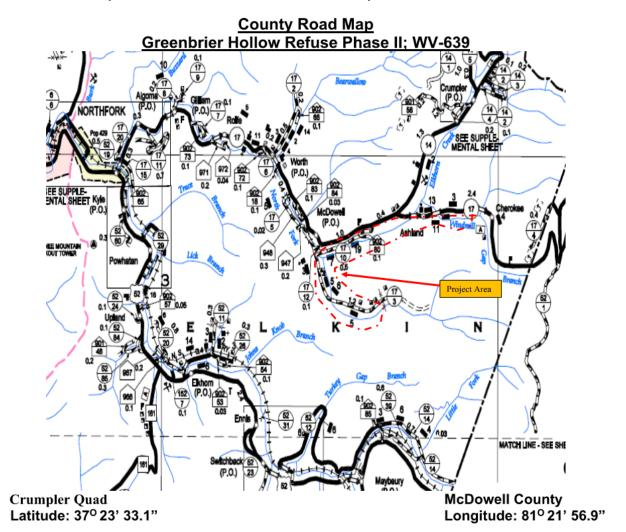


• 2 REFUSE PILES – 0.7AC TOTAL AREA



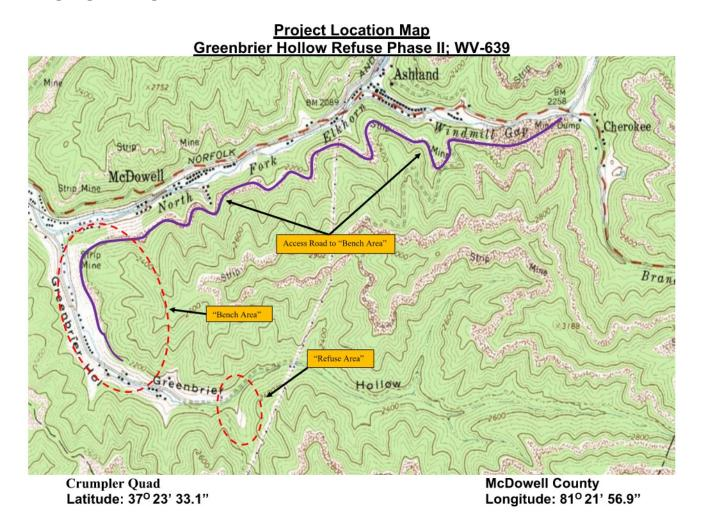
GREENBRIER HOLLOW REFUSE (PHASE II)

- LOCATED NEAR THE TOWN OF MCDOWELL IN MCDOWELL COUNTY
- HAS A BUDGET OF \$1.6M
- BROKEN UP INTO 2 MAJOR AREAS (BENCH AND REFUSE AREA)



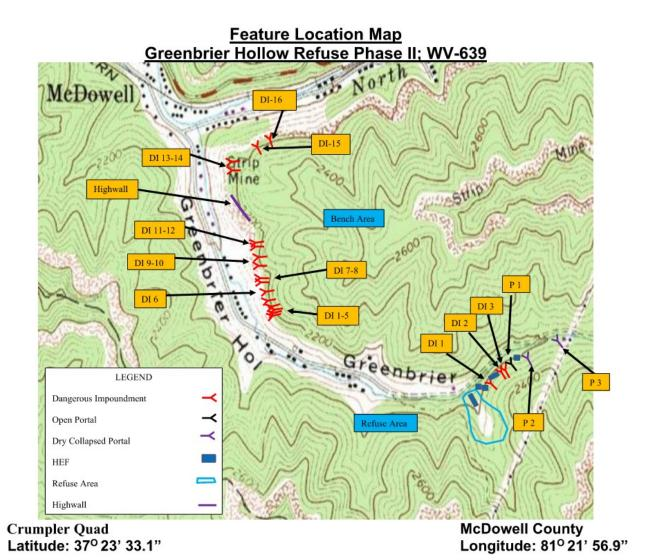
REFUSE AREA

- 1 REFUSE PILE 3AC. TOTAL
- 3 DANGEROUS IMPOUNDMENTS WORST ONE FLOWING AT AN ESTIMATED 50GPM
- 3 OPEN PORTALS (ALL DRY)
- 5 STRUCTURES NEEDING TORN DOWN



BENCH AREA

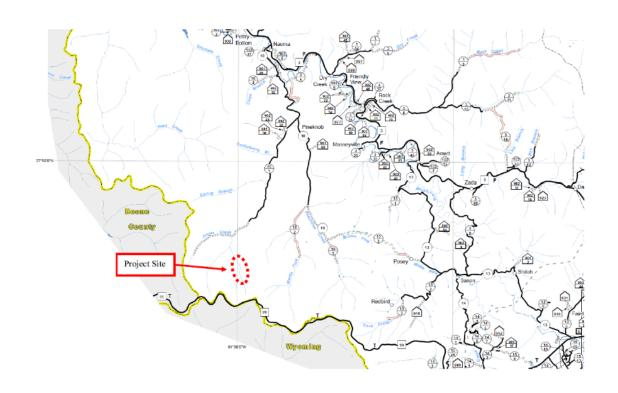
- 16 DANGEROUS IMPOUNDMENTS WORST ONE FLOWING AT 50+GPM
- 1 HIGHWALL AREA 50-60' HIGH



DREWS CREEK DANGEROUS IMPOUNDMENT

- LOCATED NEAR THE TOWN OF NAOMA IN RALEIGH COUNTY
- HAS A BUDGET OF \$271,000
- 1 MAJOR AREA OF CONCERN

Highway Map
Drews Creek Dangerous Impoundment; WV-6872

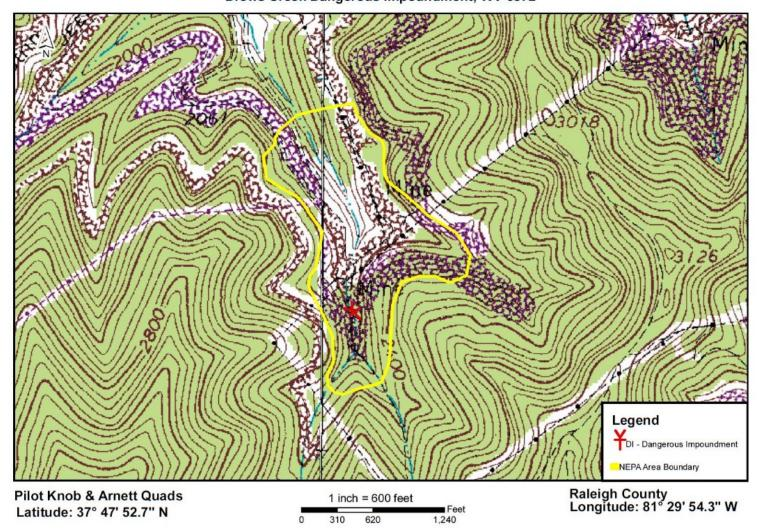


Pilot Knob & Arnett Quads Latitude: 37° 47' 52.7" N Raleigh County Longitude: 81° 29' 54.3" W

DANGEROUS IMPOUNDMENT


- CLOGGED WET SEAL PRODUCING 150 GPM+
- WATER COMING OUT 7' ABOVE THE OUTLET PIPES

NEPA Area Location Map Drews Creek Dangerous Impoundment; WV-6872



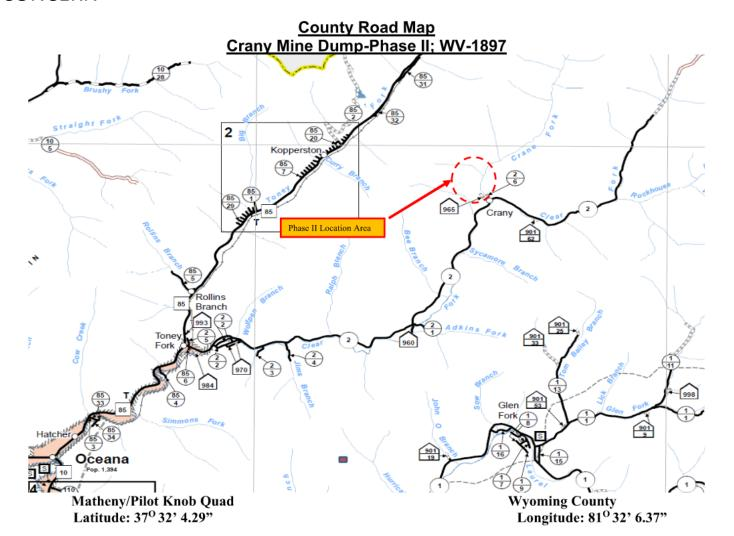
DANGEROUS IMPOUNDMENT

- BORING BENCH TO BE CONSTRUCTED ABOVE SITE
- PIEZOMETER TO BE INSTALLED
- DEWATERING OF MINE WORKS BEFORE NEW WET SEAL CAN BE CONSTRUCTED.



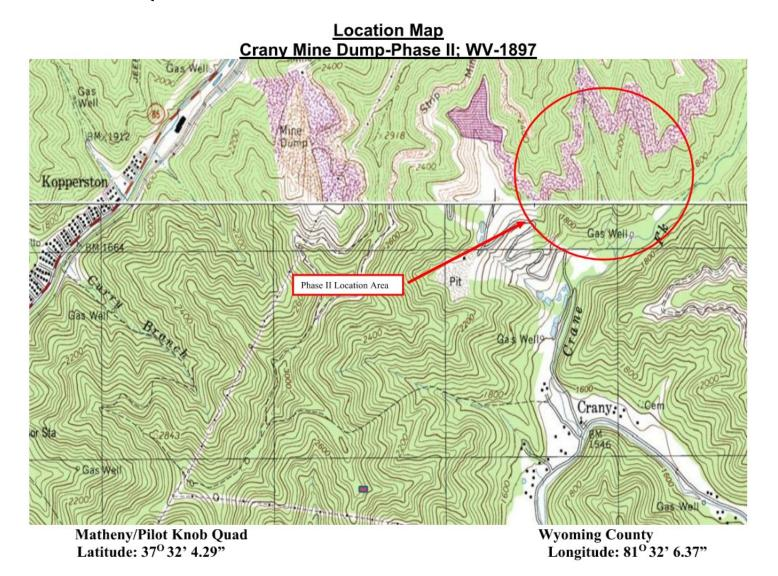
CRANY MINE DUMP (PHASE II)

- LOCATED NEAR THE TOWN OF KOPPERSTON IN WYOMING COUNTY
- HAS A BUDGET OF \$414,125
- 1 MAJOR AREA OF CONCERN



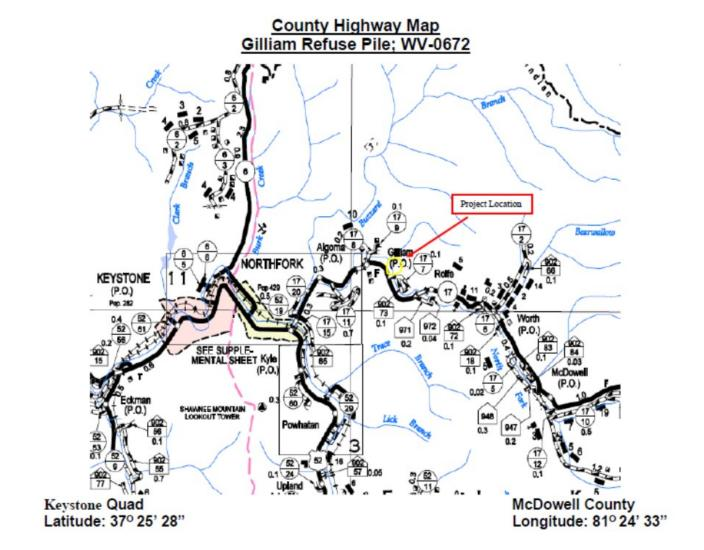
DANGEROUS PILE AND EMBANKMENT

- 10 AC. PREVIOUSLY RECLAIMED REFUSE PILE
- RECLAMATION WORK REQUIRED TO RETURN SITE TO ACCEPTABLE CONDITION



GILLIAM REFUSE PILE

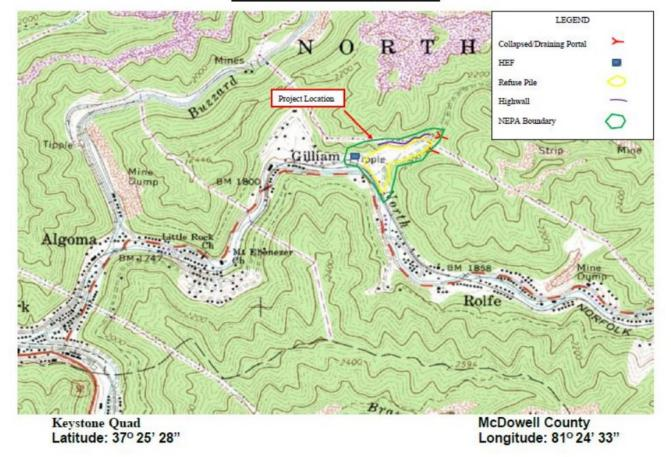
- LOCATED NEAR THE TOWN OF ALGOMA IN MCDOWELL COUNTY
- HAS A BUDGET OF \$348,500
- 5 SITES TOTAL



GILLIAM SITES

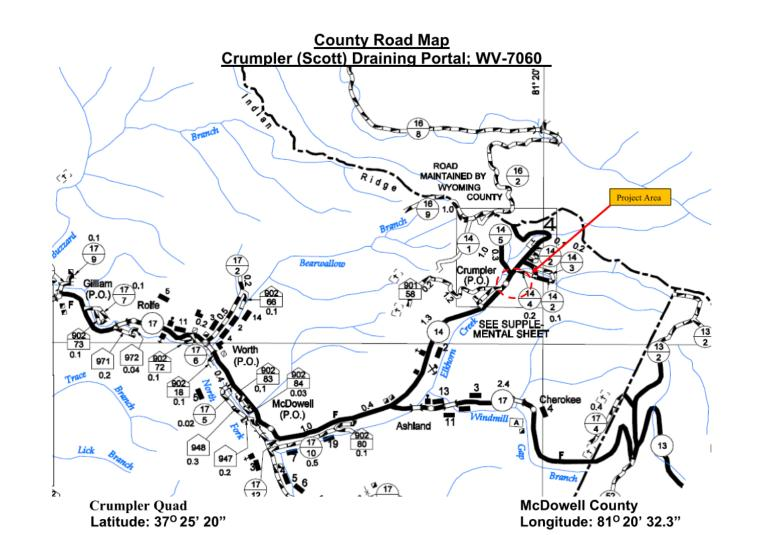
- 1 REFUSE PILE APPROX. 6.5AC.
- 1 DANGEROUS STRUCTURE TO BE TORN DOWN
- 2 DANGEROUS IMPOUNDMENTS BOTH DRAINING
- 1 HIGHWALL APPROXIMATE 500' IN LENGTH

NEPA Map Gilliam Refuse Pile; WV-0672



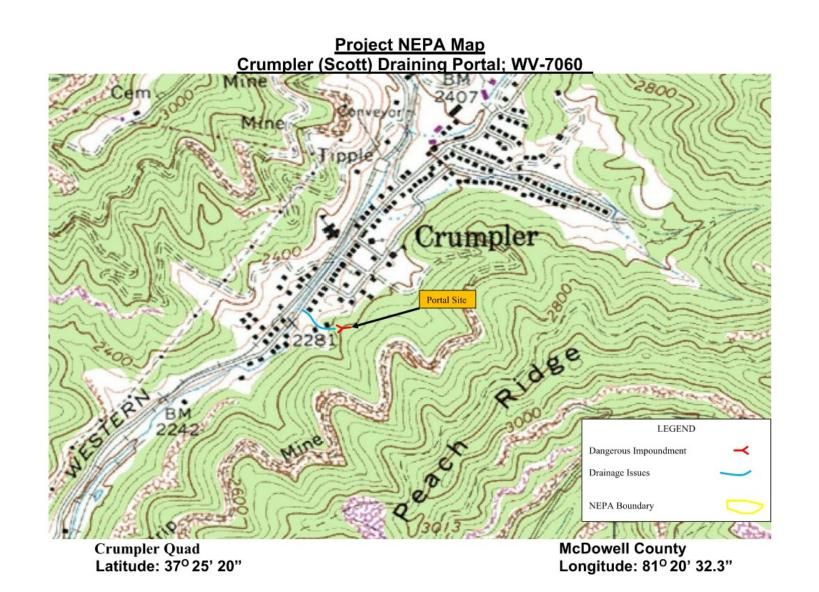
CRUMPLER (SCOTT) DRAINING PORTAL

- LOCATED NEAR THE TOWN OF CRUMPLER IN MCDOWELL COUNTY
- HAS A BUDGET OF \$60,406
- 1 SITE TOTAL



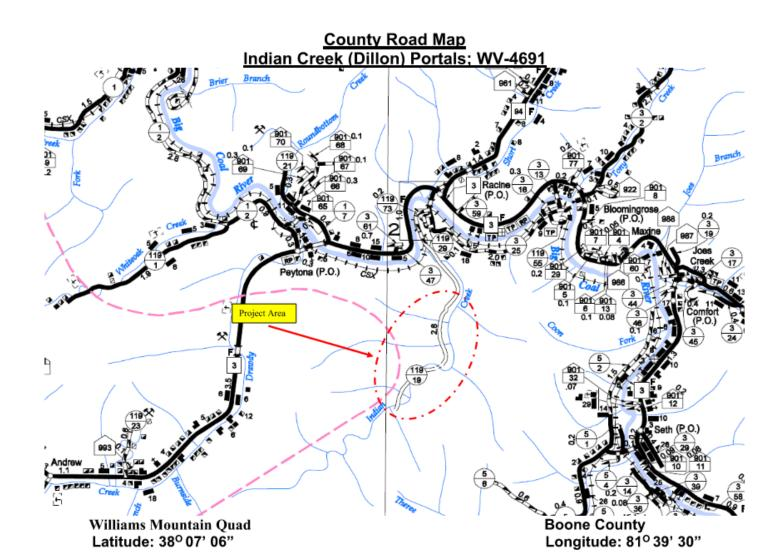
CRUMPLER DRAINING PORTAL

1 COLLAPSED DRAINING PORTAL APPROX. 200+GPM.



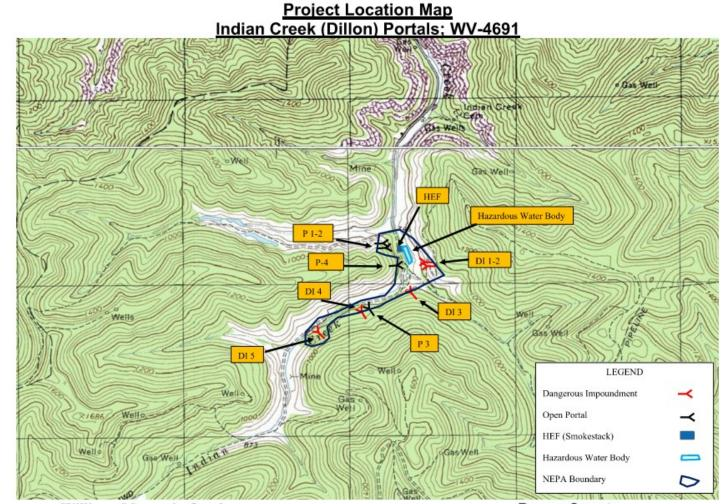
INDIAN CREEK (DILLON) PORTALS

- LOCATED NEAR THE TOWN OF RACINE IN BOONE COUNTY
- HAS A BUDGET OF \$246,513
- 1 AREA



INDIAN CREEK PORTALS

- 4 PORTALS
- 5 DANGEROUS IMPOUNDMENTS
- 1 DANGEROUS STRUCTURE TO BE TORN DOWN
- 1 HAZARDOUS WATER BODY APPROX. 0.48 AC. IMPOUNDING A 3-4' DEEP POOL OF WATER.



Williams Mountain Quad Latitude: 38° 07' 06" Boone County Longitude: 81^o 39' 30"