

west virginia department of environmental protection

Office of Oil and Gas 601 57<sup>th</sup> Street, S.E. Charleston, WV 25304 (304) 926-0450 fax: (304) 926-0452

Austin Caperton, Cabinet Secretary www.dep.wv.gov

### Thursday, April 19, 2018 WELL WORK PLUGGING PERMIT Vertical Plugging

CONSOLIDATION COAL COMPANY 1 BRIDGE STREET

MONONGAH, WV 265540000

Re: Permit approval for R-275 47-049-02477-00-00

This well work permit is evidence of permission granted to perform the specified well work at the location described on the attached pages and located on the attached plat, subject to the provisions of Chapter 22 of the West Virginia Code of 1931, as amended, and all rules and regulations promulgated thereunder, and to any additional specific conditions and provisions outlined in the pages attached hereto. Notification shall be given by the operator to the Oil and Gas Inspector at least 24 hours prior to the construction of roads, locations, and/or pits for any permitted work. In addition, the well operator shall notify the same inspector 24 hours before any actual well work is commenced and prior to running and cementing casing. Spills or emergency discharges must be promptly reported by the operator to 1-800-642-3074 and to the Oil and Gas Inspector.

Upon completion of the plugging well work, the above named operator will reclaim the site according to the provisions of WV Code 22-6-30. Please be advised that form WR-38, Affidavit of Plugging and Filling Well, is to be submitted to this office within 90 days of completion of permitted well work, as should form WR-34 Discharge Monitoring Report within 30 days of discharge of pits, if applicable. Failure to abide by all statutory and regulatory provisions governing all duties and operations hereunder may result in suspension or revocation of this permit and, in addition, may result in civil and/or criminal penalties being imposed upon the operators.

Per 35 CSR 4-5.2.g this permit will expire in two (2) years from the issue date unless permitted well work is commenced. If there are any questions, please feel free to contact me at (304) 926-0450.

James A. Martin Chie:

Operator's Well Number:<br/>Farm Name:R-275S.C. & JENNIE THORNE (C/O IU.S. WELL NUMBER:VerticalVerticalPluggingDate Issued:4/19/2018

Promoting a healthy environment.

49-02477P

# **PERMIT CONDITIONS**

West Virginia Code §22-6-11 allows the Office of Oil and Gas to place specific conditions upon this permit. Permit conditions have the same effect as law. Failure to adhere to the specified permit conditions may result in enforcement action.

### CONDITIONS

- 1. All pits must be lined with a minimum of 20 mil thickness synthetic liner.
- 2. In the event of an accident or explosion causing loss of life or serious personal injury in or about the well or while working on the well, the well operator or its contractor shall give notice, stating the particulars of the accident or explosion, to the oil and gas inspector and the Chief within twenty-four (24) hours.
- 3. Well work activities shall not constitute a hazard to the safety of persons.

49-024778

WW-4 Rev.	B 2/01	1)Date MARCH9, 20 18 2)Operator's Well No. R-275 3)API Well No. 47- 000 - 024 77
	DEPARTMENT OF ENVIR	ST VIRGINIA WVGES 47-049-72140 CONMENTAL PROTECTION DIL AND GAS
	Well Type: Oil X / Gas / Liquid (If "Gas, Production or Und	erground storage ) Deep / Shallow
5)	Location: Elevation 1001.37	Watershed BUFFALO CREEK
6)	District MANNINGTON Well Operator CONSOLIDATION COAL COMPANY	7) Designated Agent DAVID RODDY
	Address 1 BRIDGE STREET	Address 1 BRIDGE STREET
	MONONGAH, WV 26554	MONONGAH, WV 26554
8)	Oil and Gas Inspector to be notified Name SAM WARD	9)Plugging Contractor Name
	Address P.O. BOX 2327	Address
	BUCKHANNON, WV 26201	

10) Work Order: The work order for the manner of plugging this well is as follows:

SEE EXHIBIT NO. (

S.

MSHA 101 C EXEMPTION

Notification must be given to the district oil and gas inspector 24 hours before permitted work can commence.

S / Devanter Date 4/13/2018 Work order approved by inspector

## EXHIBIT NO.1

From the experience and technology developed since 1970 in plugging oil and gas wells for mining through, Consolidation Coal's Northern West Virginia Operations will utilize the following method to plug all future wells.

# SOLID PLUG METHOD

- (a) If active well: clean out to total depth and plug back according to state regulations to a minimum of 200 feet below lowest minable coal seam.
- \*(b) If abandoned well: clean out to first plug 200 feet below lowest minable coal
  - (c) Circulate through tubing or drill steel an expanding Class A cement plug from a minimum of 200 feet below minable coal seam to a point 100 feet above minable coal.

50cu 4/13/2018

Circulate through tubing or drill steel an expanding Class A cement plug from 100 feet above coal seam to surface.

A monument will be installed with API No. and stating "solid plug".

U.S. Department of Labor

.....

.

Mine Safety and Health Administration 4015 Wilson Boulevard Arlington, Virginia 22203-1984



JUL 1 3 2001

In the matter of Consolidation Coal Company Robinson Run No. 95 I.D. No. 46-01318

Petition for Modification

Docket No. M-2001-015-C

#### PROPOSED DECISION AND ORDER

On February 6, 2001, a petition was filed seeking a modification of the application of 30 CFR 75.1700 to Petitioner's Robinson Run No. 95 Mine. The Petitioner alleges that the alternative method outlined in the petition will at all times guarantee no less than the same measure of protection afforded by the standard.

The alternative method proposed by the petitioner is similar to that approved under similar petitions for modification with the exception of certain terms and conditions. Specifically, the District Manager has the authority to allow mining within 300 feet without plugging, and to accept wells cleaned and plugged prior to the effective date of this Order if the plugging methods are documented and meet the terms and conditions of this Order.

MSHA personnel conducted an investigation of the petition and filed a report of their findings and recommendations with the Administrator for Coal Mine Safety and Health. After a careful review of the entire record, including the petition and MSHA's investigative report and recommendation, this Proposed Decision and Order (PDO) is issued.

#### Finding of Fact and Conclusion of Law

The alternative method proposed by the Petitioner (as amended by MSHA) will at all times guarantee no less than the same measure of protection afforded the miners under 30 CFR 75.1700.

The petitioner reports that more than 550 oil and gas wells have been plugged and more than 475 plugged wells have been successfully mined through since the company first received modifications to the application of the standard at several of its other mines. Further, the petitioner adopted the special terms and condition MSHA imposed in Docket No. M-1990-066-C for the Shoemaker Mine. The petitioner plans to clean out and plug all wells including those with existing plugging affidavits, prior to mining through.

2

Typically, the wells are less than 2000 feet deep. The Robinson Run No. 95 Mine is extracting coal on the Pittsburgh Coal Seam. There are old workings on the coal seams above, and coal seams which are greater than 24 inches thick both above and below the current mine workings at various locations. Generally, the Pittsburgh Coal Seam is 200 to 700 feet from the surface depending upon the topography. The majority of the wells which will be plugged were drilled before 1930 prior to enactment of any drilling or plugging standards. Also, many of the well were abandoned before federal or state regulations became effective.

Unless the existing records show that an abandoned well was plugged using techniques equivalent to this proposed decision and order's terms and condition, and that information is submitted and accepted in accordance with Paragraph 2(s) as providing the required level of safety by the District Manager, the well shall be again cleaned, inadequate plugging materials drilled out and the well plugged in accordance with the terms and conditions of this proposed decision and order before such wells may be cut through or approached within the allowed limits. The summary information provided by the petition suggests that special attention to securing and interpreting the suite of drill logs required by Paragraph 1(a)(4) is needed to ensure that, at a minimum, the expanding cement plug extends from at least 200 feet below the lowest minable seam through 100 feet above the highest minable seam, unless the seams are separated by an interval greater than 300 feet, in which case each seam may be plugged individually.

On the basis of the petition and the findings of MSHA's investigation, Consolidation Coal Company is granted a modification of the application of 30 CFR 75.1700 to its Robinson Run No. 95 Mine. The mine is currently plugging and cutting through oil and gas wells using the special terms and conditions granted in the Proposed Decision and Order for Docket No. M-1979-261-C finalized August 18, 1980. This PDO will supercede the terms and conditions of that Order when it becomes effective.

#### ORDER.

Wherefore, pursuant to the authority delegated by the Secretary of Labor to the Administrator for Coal Mine Safety and Health, and pursuant to Section 101(c) of the Federal Mine Safety and Health Act of 1977, 30 U.S.C., sec. 811(c), it is ordered that Consolidation Coal Company's Petition for Modification of the application of 30 CFR 75.1700 at the Robinson Run No. 95 Mine is hereby: . •

1.5

- GRANTED, for mining through or near (whenever the safety barrier diameter is reduced to a distance less than the District Manager would approve pursuant to Section 75.1700) plugged oil or gas wells penetrating the Pittsburgh seam and other minable coal seams, conditioned upon compliance with the following terms and conditions:
- 1. Procedures to be utilized when plugging oil or gas wells.
  - a. <u>Cleaning out and preparing oil and gas wells.</u> Prior to plugging an oil or gas well, the following procedure shall be followed:
    - (1) A diligent effort shall be made to clean the borehole to the original total depth. If this depth cannot be reached, the borehole shall be cleaned out to a depth which would permit the placement of at least 200 feet of expanding cement below the base of the lowest minable coal bed.
    - (2) When cleaning the borehole, a diligent effort shall be made to remove all the casing in the borehole. If it is not possible to remove all casing, the casing which remains shall be perforated, or ripped, at intervals spaced close enough to permit expanding cement slurry to infiltrate the annulus between the casing and the borehole wall for a distance of at least 200 feet below the base of the lowest minable coal bed.
    - (3) If the cleaned-out borehole produces gas, a mechanical bridge plug shall be placed in the borehole in a competent stratum at least 200 feet below the base of the lowest minable coal bed, but above the top of the uppermost hydrocarbon-producing stratum. If it is not possible to set a mechanical bridge plug, a substantial brush plug may be used in place of the mechanical bridge plug.
    - (4) A suite of logs shall be made consisting of a caliper survey, directional deviation survey, and log(s) suitable for determining the top and bottom of the lowest minable coal bed and

.

potential hydrocarbon producing strata and the location for the bridge plug.

- (5) If the uppermost hydrocarbon-producing stratum is within 200 feet of the base of the lowest minable coal bed, properly placed mechanical bridge plugs or a suitable brush plug described in Subparagraph (a) (3) shall be used to isolate the hydrocarbon producing stratum from the expanding cement plug. Nevertheless, a minimum of 200 feet of expanding cement shall be placed below the lowest minable coal bed.
- (6) The wellbore shall be completely filled and circulated with a gel that inhibits any flow of gas, supports the walls of the borehole, and increases the density of the expanding cement. This gel shall be pumped through open-end tubing run to a point approximately 20 feet above the bottom of the cleaned out area of the borehole or bridge plug.
- b. <u>Plugging oil or gas wells to the surface.</u> The following procedures shall be utilized when plugg-ing gas or oil wells to the surface:
  - (1) A cement plug shall be set in the wellbore by pumping an expanding cement slurry down the tubing to displace the gel and fill the borehole to the surface. (As an alternative, the cement slurry may be pumped down the tubing so that the borehole is filled with Portland cement or a Portland cement-fly ash mixture from a point approximately 100 feet above the top of the lowest minable coal bed to the surface with an expanding cement plug extending from at least 200 feet below the lowest minable coal bed to the bottom of the Portland cement.) There shall be at least 200 feet of expanding cement below the base of the lowest minable coal bed.
  - (2) A small quantity of steel turnings, or other small magnetic particles, shall be embedded in the top of the cement near the surface to serve as a permanent magnetic monument of the borehole.

, juli

- c. <u>Plugging oil or gas wells using the vent pipe</u> <u>method.</u> The following procedures shall be utilized when using the vent pipe method for plugging oil and gas wells:
  - (1) A 4½-inch or larger vent pipe shall be run into the wellbore to a depth of 100 feet below the lowest minable coal bed and swedged to a smaller diameter pipe, if desired, which will extend to a point approximately 20 feet above the bottom of the cleaned out area of the borehole or bridge plug.
  - (2) A cement plug shall be set in the wellbore by pumping an expanding cement slurry, Portland cement, or a Portland cement-fly ash mixture down the tubing to displace the gel so that the borehole is filled with cement. The borehole and the vent pipe shall be filled with expanding cement for a minimum of 200 feet below the base of the lowest minable coal bed. The top of the expanding cement shall extend upward to a point approximately 100 feet above the top of the lowest minable coal bed.
  - (3) All fluid shall be evacuated from the vent pipe to facilitate testing for gases. During the evacuation of fluid, the expanding cement shall not be disturbed.
  - (4) The top of the vent pipe shall be protected to prevent liquids or solids from entering the wellbore, but permit ready access to the full internal diameter of the vent pipe when necessary.
- d. <u>Plugging oil and gas wells for use as degasifica-</u> <u>tion boreholes.</u> The following procedures shall be utilized when plugging oil or gas wells for subsequent use as degasification boreholes:
  - A cement plug shall be set in the wellbore by pumping an expanding cement slurry down the tubing to displace the gel and provide at least 200 feet of expanding cement below the lowest minable coal bed. The top of the

expanding cement shall extend upward to a point above the top of the coal bed being mined. This distance shall be based on the average height of the roof strata breakage for the mine.

- (2) To facilitate methane drainage, degasification casing of suitable diameter, slotted or perforated throughout its lower 150 to 200 feet, shall be set in the borehole to a point 10 to 30 feet above the top of the expanding cement.
- (3) The annulus between the degasification casing and the borehole wall shall be cemented from a point immediately above the slots or perforations to the surface.
- (4) The degasification casing shall be cleaned out for its total length.
- (5) The top of the degasification casing shall be fitted with a wellhead equipped as required by the District Manager. Such equipment may include check valves, shut-in valves, sampling port, flame arrestor equipment, and security fencing.
- 2. The following cut-through procedures (a-t) apply whenever the petitioner reduces the safety barrier diameter to a distance less than the District Manager would approve pursuant to Section 75.1700 or proceeds with an intent to cut through a plugged well:
  - a. Prior to reducing the safety barrier to a distance less than the District Manager would approve pursuant to Section 75.1700 or proceeding with an intent to cut through a plugged well, the operator shall notify the District Manager or his designee.
  - b. The MSHA District Manager or designee may conduct a conference prior to mining through any plugged well to review and approve the specific procedures for mining through the well. Representatives of the operator, the representative of the miners, and the appropriate State agency shall be informed, within a reasonable time prior to the conference, and be given an opportunity to attend

and participate. This meeting may be called by the operator.

- c. Mining in close proximity to or through a plugged well shall be done on a shift approved by the District Manager or designee.
- d. The District Manager or designee, representative of the miners, and the appropriate State agency shall be notified by the operator in sufficient time prior to the mining through operation in order to have an opportunity to have representatives present.
- e. When using continuous mining equipment, drivage sights shall be installed at the last open crosscut near the place to be mined to ensure intersection of the well. The drivage sites shall not be more than 50 feet from the well. When using longwall mining methods, drivage sights shall be installed on 10-foot centers for a distance of 50 feet in advance of the well bore. The drivage sights shall be installed in the headgate and tailgate.
- f. Firefighting equipment, including fire extinguishers, rock dust, and sufficient fire hose to reach the working face area of the mining through shall be available when either the conventional or continuous mining method is used. The fire hose shall be located in the last open crosscut of the entry or room. All fire hoses shall be ready for operation during the mining through.
- g. Sufficient supplies of roof support and ventilation materials shall be available and located at the last open crosscut. In addition, an emergency plug and/or plugs shall be available in the immediate area of the cut through.
- h. The quantity of air required by the approved mine ventilation plan, but not less than 6,000 cubic feet of air per minute for scrubber equipped continuous miners or not less than 9,000 cubic feet per minute for continuous miner sections using auxiliary fans or line brattice only, shall be used to ventilate the working face during the mining through operation. The quantity of air

.

•••

required by the ventilation plan, but not less than 30,000 cfm, shall reach the working face of each future longwall during the mine-through operation.

- i. Equipment shall be checked for permissibility and serviced on the shift prior to mining through the well.
- j. The methane monitor(s) on the continuous mining machine or the longwall shear and face shall be calibrated on the shift prior to mining through the well.
- k. When mining is in progress, tests for methane shall be made with a hand-held methane detector at least every 10 minutes from the time that mining with the continuous mining machine is within 30 feet of the well until the well is intersected and immediately prior to mining through. When mining with longwall mining equipment, the tests for methane shall be made at least every 10 minutes when the longwall face is within 10 feet of the well. During the actual cutting through process, no individual shall be allowed on the return side until mining through has been completed and the area has been examined and declared safe.
- 1. When using continuous mining methods, the working place shall be free from accumulations of coal dust and coal spillages, and rock dust shall be placed on the roof, rib and floor to within 20 feet of the face when mining through or near the well on the shift or shifts during which the cut through will occur. On longwall sections rock dusting shall be conducted and placed on the roof, rib, and floor up to both headgate and tailgate gob.
- m. When the wellbore is intersected, all equipment shall be deenergized and the place thoroughly examined and determined safe before mining is resumed. Any well casing shall be removed and no open flame shall be permitted in the area until adequate ventilation has been established around the wellbore.

- n. After a well has been intersected and the working place determined safe, mining shall continue inby the well a sufficient distance to permit adequate ventilation around the area of the wellbore.
- o. No person shall be permitted in the area of the mining through operation except those actually engaged in the operation, company personnel, representatives of the miners, personnel from MSHA, and personnel from the appropriate State agency.
- p. The mining through operation shall be under the direct supervision of a certified official. Instructions concerning the mining through operation shall be issued only by the certified official in charge.
- q. MSHA personnel may interrupt or halt the mining through operation when it is necessary for the safety of the miners.
- r. A copy of the petition shall be maintained at the mine and be available to the miners.
- s. The Petitioner shall file a plugging affidavit setting forth the persons who participated in the work, a description of the plugging work, and a certification by the Petitioner that the well has been plugged as described.
- t. Within 60 days after this PDO becomes final, the Petitioner shall submit proposed revisions for its approved 30 CFR Part 48 training plan to the Coal Mine Safety and Health District Manager. These proposed revisions shall include initial and refresher training regarding compliance with the terms and conditions stated in the PDO.

Any party to this action desiring a hearing on this matter must file in accordance with 30 CFR 44.14, within 30 days. The request for hearing must be filed with the Administrator for Coal Mine Safety and Health, 4015 Wilson Boulevard, Arlington, Virginia 22203.

If a hearing is requested, the request shall contain a concise summary of position on the issues of fact or law desired to be raised by the party requesting the hearing, including specific objections to the proposed decision. A party other than Petitioner who has requested a hearing shall also comment upon all issues of fact or law presented in the petition, and any party to this action requesting a hearing may indicate a desired hearing site. If no request for a hearing is filed within 30 days after service thereof, the Decision and Order will become final and must be posted by the operator on the mine bulletin board at the mine.

chael Ø./Lawless

Deputy Administrator for Coal Mine Safety and Health

, . .

#### <u>Certificate of Service</u>

I hereby certify that a copy of this proposed decision was served personally or mailed, postage prepaid, this <u>/3</u><sup>200</sup> day of <u>July</u>, 2001 to: Robert M. Vukas, Esq. CONSOL, Inc. Consol Plaza 1800 Washington Road Pittsburgh, Pennsylvania 15241-1421

Addressee of Record Mr. James Siko, Superintendent Consolidation Coal Company Robinson Run No. 95 RT. 2, Box 152 Mannington, West Virginia 26582

. .

> Ms. Joyce A. Hanula United Mine Workers of America 8315 Lee Highway Fairfax, Virginia 22031-2215

an H. Lea

SUSAN Y. LEE Mine Safety and Health Technician

cc: Mr. Ronald L. Harris

#### - 3/8/2018

API

Table Descriptions

Contact Information

Usage Notes

Disclaimer

WVGES Main

County Code Translations

Permit-Numbering Series



#### Select County: (049) Marion . Select datatypes: (Check All) WVGES ✓ Location Enter Permit #: 72141 Production Owner/Completion Stratigraphy Get Data Reset ✓ Logs Pav/Show/Water

WV Geological & Economic Survey;

"Pipeline"

#### "Pipeline-Plus" New Well: County = 049 Permit = 72141

✓ Plugging

" Sample

Bim Hole Loc

Report Time: Thursday, March 08, 2018 6:04:44 AM

Location Information: View Map

COUNTY PERMIT TAX DISTRICT QUAD 75 QUAD 15 LAT DD LON DD UTME UTMN 4704972141 Marion 72141 Mannington Glover Gap Mannington 39.528253 -80.427342 549216.8 4375556.6

There is no Bottom Hole Location data for this well

Owner Information:

API CMP\_DT SUFFIX STATUS SURFACE\_OWNER WELL NUM CO\_NUM LEASE LEASE\_NUM MINERAL\_OWN OPERATOR\_AT\_COMPLETION PROP\_VD PROP\_TRGT\_FM TFM\_EST\_PR 4704972141 -/-/-Original Loc Prpty Map PG West 728 Hope Natural Gas Company

#### Completion Information:

API CMP 4704972141 -/-/-CMP\_DT SPUD\_DT ELEV DATUM FIELD DEEPEST FM DEEPEST FMT INITIAL CLASS FINAL CLASS TYPE RIG CMP MTHD TVD TMD NEW FTG G BEF G AFT O BEF O AFT NGL BEF NGL AFT P BEF TI BEF P AFT TI AFT BH P BEF BH Jula unclassified unclassified not available unknown unknown

There is no Pay data for this well

There is no Production Gas data for this well

There is no Production Oil data for this well \*\* some operators may have reported NGL under Oil

There is no Production NGL data for this well \*\* some operators may have reported NGL under Oil

There is no Production Water data for this well

There is no Stratigraphy data for this well

There is no Wireline (E-Log) data for this well

There is no Plugging data for this well

There is no Sample data for this well

#### NVGES - Oil and Gas Wells of West Virginia C CANSER WVGES Home Page Other WVGES IMS Maps Interactive Map Help Map F.A.Q.s "Pipeline" "Pipeline-Plus" Disclaimer Remember to allow popupe and javascripts for this site. **Refresh Map** Auto Refresh 1004 # 200 LAYERS All Layers Gas and Oil Data G Misc Layers Combination Wells Base Layers Refresh Map Auto Refresh Help: A closed group, click to open. An open group, click to close. A map layer. A hidden group/layer, click to make visible. A visible group/layer, click to hide. A visible layer, but not at this scale. A partially visible group, click to make visible. An inactive layer, click to make active. The active layer. F The layer is hyperlinked to further information. Glover Gap Gas and Oil Well Legend: Marion Mannington \* Gas Well · Oil Well Combination (Oil and Gas) Well 4 Dry Well A Service Well Other Well (including Permits) 72140

49-024-77

47-049-024778

WW-4A Revised 6-07 1) Date: MARCH 9, 2018

2) Operator's Well Number

R-275

049

3) API Well No.: 47 -

.....

#### STATE OF WEST VIRGINIA DEPARTMENT OF ENVIRONMENTAL PROTECTION, OFFICE OF OIL AND GAS NOTICE OF APPLICATION TO PLUG AND ABANDON A WELL

4) Surface Ow	ner(s) to be served: 5) (a)	Coal Operator	
(a) Name	S.C. & JENNIE THORNE (c/o PATTY STURM) et al	Name	CONSOLIDATION COAL CO.
Address	492 HEAVENER GROVE RD.	Address	1 BRIDGE STREET
	BUCKHANNON, WV 26201		MONONGAH, WV 26554
(b) Name		(b) Coal Ow	ner(s) with Declaration
Address		Name	
		Address	
(c) Name		Name	
Address	-	Address	
6) Inspector	SAM WARD	(c) Coal Les	see with Declaration
Address	P.O. BOX 2327	Name	see with beclaration
Address	BUCKHANNON, WV 26201	Address	
m.11		Autress	
Telephone	(304) 389-7583		

TO THE PERSONS NAMED ABOVE: You should have received this Form and the following documents:

(1) The application to Plug and Abandon a Well on Form WW-4B, which sets out the parties involved in the work and describes the well its and the plugging work order; and

(2) The plat (surveyor's map) showing the well location on Form WW-6.

The reason you received these documents is that you have rights regarding the application which are summarized in the instructions on the reverses side. However, you are not required to take any action at all.

Take notice that under Chapter 22-6 of the West Virginia Code, the undersigned well operator proposes to file or has filed this Notice and Application and accompanying documents for a permit to plug and abandon a well with the Chief of the Office of Oil and Gas, West Virginia Department of Environmental Protection, with respect to the well at the location described on the attached Application and depicted on the attached Form WW-6. Copies of this Notice, the Application, and the plat have been mailed by registered or certified mail or delivered by hand to the person(s) named above (or by publication in certain circumstances) on or before the day of mailing or delivery to the Chief.

	frink - Sel	1	Office of Cill and Gas
	Well Operator	CONSOLIDATION COAL COMPANY	105 t. 0 - 1110
	By:	DAVID RODDY	AFR 1 2 2018
	Its:	PROJECT ENGINEER	VA/ Department of
and the second	Address	1 BRIDGE STREET	Environmental Protection
OFFICIAL SEAL		MONONGAH, WV 26554	
Notary Public, State of West Virginia	Telephone	(304) 534-4748	
199 Broadviow Avenue Fairmont, WV 26554 My commission expires June 13, 2024 Subscribed and sworn before me the	s 20 th di	ay of March 2018 De Storing Notary Public	
My Commission Expires	-AA	ue 13, 2024	
Oil and Gas Privacy Notice	-11		

The Office of Oil and Gas processes your personal information, such as name, address and phone number, as a part of our regulatory duties. Your personal information may be disclosed to other State agencies or third parties in the normal course of business or as needed to comply with statutory or regulatory requirements, including Freedom of Information Act requests. Our office will appropriately secure your personal information. If you have any questions about our use of your personal information, please contact DEP's Chief Privacy Officer at depprivacyoffier@wv.gov.

WW-9	
(5/16)	API Number 47 - 049 Operator's Well No. R-275
STATE OF WEST VIR DEPARTMENT OF ENVIRONMEN OFFICE OF OIL ANI FLUIDS/ CUTTINGS DISPOSAL & RE	TAL PROTECTION D GAS
Operator Name Consolidation Coal Company	OP Code 10950
Watershed (HUC 10) BUFFALO CREEK Quadra	
Do you anticipate using more than 5,000 bbls of water to complete the prop Will a pit be used? Yes No	oosed weil work? Yes No
If so, please describe anticipated pit waste:	
Will a synthetic liner be used in the pit? Yes No 🗹	If so, what ml.?
Proposed Disposal Method For Treated Pit Wastes:	
Land Application (if selected provide a complete Underground Injection (UIC Permit Number Reuse (at API Number	)
Off Site Disposal (Supply form WW-9 for dispo Conter (Explain Tanks, see attached letter	sallocation) - Dev 4/13/2018
Will closed loop systembe used? If so, describe: Yes. Gel circulated from ta	
Drilling medium anticipated for this well (vertical and horizontal)? Air, free	shwater, oil based, etc. Gel or Cement
-If oil based, what type? Synthetic, petroleum, etc	
Additives to be used in drilling medium? Bantonite, Blearbonate of Soda	
Drill cuttings disposal method? Leave in pit, landfill, removed offsite, etc	Shaker cutting buried on site.
-If left in pit and plan to solidify what medium will be used? (cema	
andfill or officite name/namit number N/A	
	······································

Permittee shall provide written notice to the Office of Oil and Cas of any load of drill cuttings or associated waste rejected at any West Virginia solid waste facility. The notice shall be provided within 24 hours of rejection and the permittee shall also disclose where it was properly disposed.

I certify that I understand and agree to the terms and conditions of the GENERAL WATER POLLUTION PERMIT issued on April 1, 2016, by the Office of Oil and Gas of the West Virginia Department of Environmental Protection. I understand that the provisions of the permit are enforceable by law. Violations of any term or condition of the general permit and/or other applicable law or regulation can lead to enforcement action.

I certify under penalty of law that I have personally examined and am familiar with the information submitted on this application form and all attachments thereto and that, based on my inquiry of those individuals immediately responsible for obtaining the information, I believe that the information is true, accurate, and complete. I am aware that there are significant penalties for submitting false information, including the possibility of fine or imprisonment.

Company Official Signature Company Official (Typed Name) DAVID RODDY Company Official Title Project Engineer Enr , 20 /8 and swom before one think Old day of Notary Public, State of West Virgicia JANET L LEVING Notary Public 199 Broadyjow Avenue Fairmont, WV 26554 Capifennission errires June 13, 29

.....

Form	WW-9	

Form WW-9		Operator's Well	No. R-275
	Contraction of the second s	and the second	
Proposed Revegetation Treatme	nt: Acres Disturbed	Proveg ctation pH	
_	Tons/acre or to correct		
Fertilizer type 10-20-	20 or equivalent		
Fertilizer amount 500		lbs/acre	
Mukh_2		Tons/acre	
		Seed Maxtures	
Temp	orary	Permanen	it
Seed Type	ibs/acre	Seed Type	lbs/acre
See Attachment	160	See Attachment	<u> 10 0</u>
		and a state of the	
	-	and the state of t	
	the second s		
Attach: Maps(s) of road, location, pit and provided). If water from the pit v (L, W), and area in acres, of the	will be land applied, provi	application (unless engineered plans including ide water volume, include dimensions (L, W,	; this info have been D) of the pit, and dimensio
Photocopied section of involved	7.5' topographic sheet.		
Plan Approved by:	0 Devand	ΞŢ-	
Comments:			

-

	$\sim$				
Plan Approved by:	SoDe	burgett			
Comments:					
				ana za ku i suna na adala a ana ang ang ang ang ang ang ang ang	
				•	
		······			
	•				and an
Title: OG Ing	Deater		Date: 4/13/204		
	1	. /		7	
Field Reviewed?	() Yes	$(\underline{X})$	)No		

49-024TIP

HARD

.00 7.00 25.00 .00

25

90 85 00 00

85 85

85 83

60

00

.00 .00 .00 .00

4300640

17

896392131

ORG OR OR

0Ŕ OR

Crn Crn

OŔ

5

#### NOTICE TO CONSUMERS

"Notice: Arbitration/conciliation/mediation required by several states. Under the seed laws of several states, arbitration, mediation, or conciliation is required as a prerequisite to maintaining a legal action based upon the faiture of seed, to which this notice is attached, to produce as represented. The consumer shall life a complaint (swom for AR, FL, IN, MS, SC, TX, WA; signed only CA, ID, ND, SD) along with the required ting tee (where applicable) with the Commissioner/Director/Secretary of Agriculture, Seed Commissioner (N), or Chief Agricultural Officer within such time as to permit inspection of the crops, plants, or trees by the designated agency and the seedsman from whom the seed was purchased. A copy of the complaint shall be sent to the selier by certified or registered mail or as otherwise provided by state statue."

NOTICE TO BUYER: WE WARRANT THAT SEEDS WE SELL WILL CONFORM TO THE LABEL DESCRIPTION REQUIRED UNDER STATE AND FEDERAL LAWS, WITHIN RECOGNIZED TOLERANCES. WE MAKE NO WARRANTIES, EXPRESSED OR IMPLIED, OF MERCHANTABILITY, FITNESS FOR PURPOSE, OR OTHERWISE, WHICH WOULD EXTEND BEYOND SUCH DESCRIPTIONS, AND IN ANY EVENT OUR LIABILITY FOR BREACH OF ANY WARRANTY OR CONTRACT WITH RESPECT TO SUCH SEED IS LIMITED TO THE PURCHASE PHICE OF SUCH SFEDS.

\* 1064 E MAIN HWY 60 HOUSE #2 \* MOREHEAD KY 40351 \* AMS # 4923

MIXT Lot	URE-Coi ND:7M10 CROP:	istal : 200 .58	seed 2019 Inert:	5 1.56	NT 50 Weed seed:	.26
KIND ANNUAL ORCHAR COATIN PERENN	IND NNUAL RYEGRASS RCHARDGRASS DATING MATERIAL RENNIAL RYEGRASS		Mag Poti	omrc		
	g mater			LINI NOT	Stated	
TIMOTH	Mothy Rosfoot trefoil Ating material	FOTI		CL II Not	1ax Stated	
	CLOVER G MATER	IAL		SEM	INOLE	

Memo Treatments

NOXIOUS WEEDS PER LB:



APR 1 2 2018

WV Department of Environmental Protection

.

Consolidation Coal Company Northern West Virginia Operations 1 Bridge Street Monongah, WV 26554

 phone:
 304-534-4748

 fax:
 304-534-4739

 e-mail:
 ronnieharsh@consolenergy.com

 web:
 www.coalsource.com

\*Name: RONNIE HARSH \*title: Project Engineer

April. 7, 2014

Department of Environmental Protection Office of Oil and Gas 601 57<sup>th</sup> Street, SE Charleston, WV 25304-2345 Phone: (304) 926-0499 Far: (304) 926-0452

To Whom It May Concern:

As per the Department of Environmental Protection, Office of Oil and Gas request, Consolidation Coal Company, Northern West Virginia Operations, submits the following procedures utilizing pit waste.

Upon submitting a well work application (without general permit for Oil and Gas Pit Waste Discharge Application), Consolidation Coal Company, Northern West Virginia Operations, will construct no pits, but instead will use mud tanks to contain all drilling muds.

Once the well is completed, that material (minus the cave material) will be trucked to the next well to be plugged or to DEP impoundment facilities number U-78-83, U-104-83, or U-1011-93.

Sincerely,

Roma Nind

Ronnie Harsh Project Engineer

RECEIVED Office of Oil and Gas APR 1 2 2018

WV Departmental Protection

# 49-024778

WW-9- GPP Rev. 5/16

# N/A

Page \_\_\_\_\_ of \_\_\_\_\_ API Number 47 - \_\_\_\_\_ Operator's Well No.

Quad: GLOVER GAP, WV 7.5'

#### STATE OF WEST VIRGINIA DEPARTMENT OF ENVIRONMENTAL PROTECTION OFFICE OF OIL AND GAS GROUNDWATER PROTECTION PLAN

Operator Name: CONSOLIDATION COAL COMPANY

Watershed (HUC 10): BUFFALO CREEK

Farm Name:

1. List the procedures used for the treatment and discharge of fluids. Include a list of all operations that could contaminate the groundwater.

2. Describe procedures and equipment used to protect groundwater quality from the list of potential contaminant sources above.

 List the closest water body, distance to closest water body, and distance from closest Well Head Protection Area to the BECEIVED Gas Office of Oil and Gas

APR 1 2 2018

WV Department of Environmental Protection

4. Summarize all activities at your facility that are already regulated for groundwater protection.

5. Discuss any existing groundwater quality data for your facility or an adjacent property.

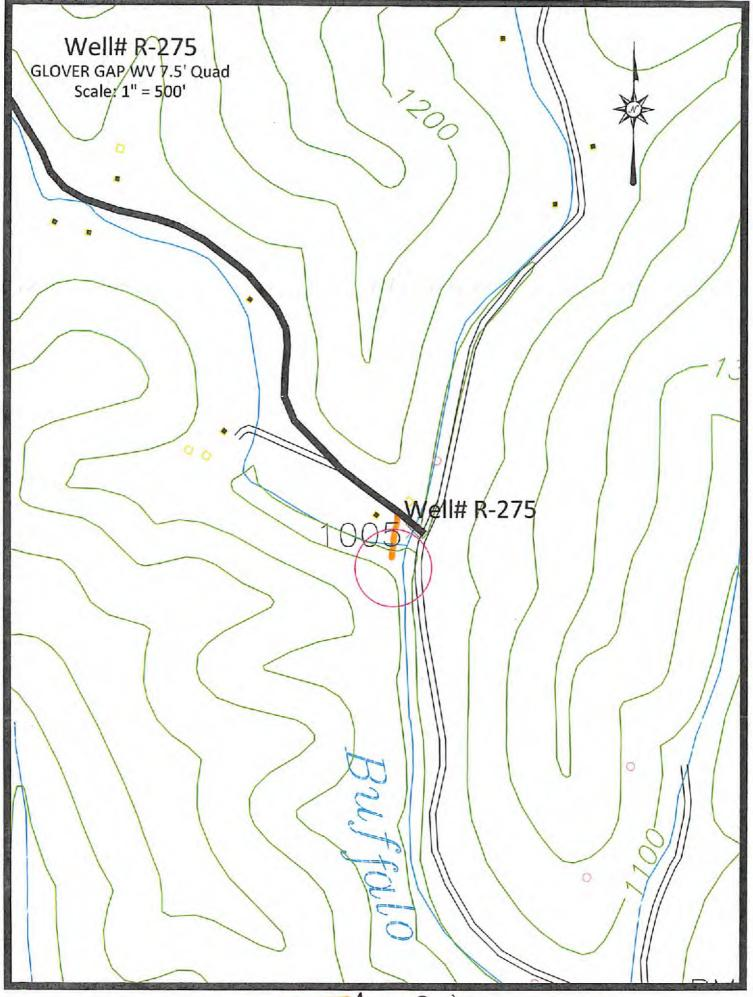
6.	Provide a statement that no waste material will be used for deicing or fill material on the property.
7.	Describe the groundwater protection instruction and training to be provided to the employees. Job procedures shall provide direction on how to prevent groundwater contamination
Γ	
	RECEIVED Office of Oil and Gas
	NDB 1 2 2018
L	WV Department of Environmental Protection

8. Provide provisions and frequency for inspections of all GPP elements and equipment.

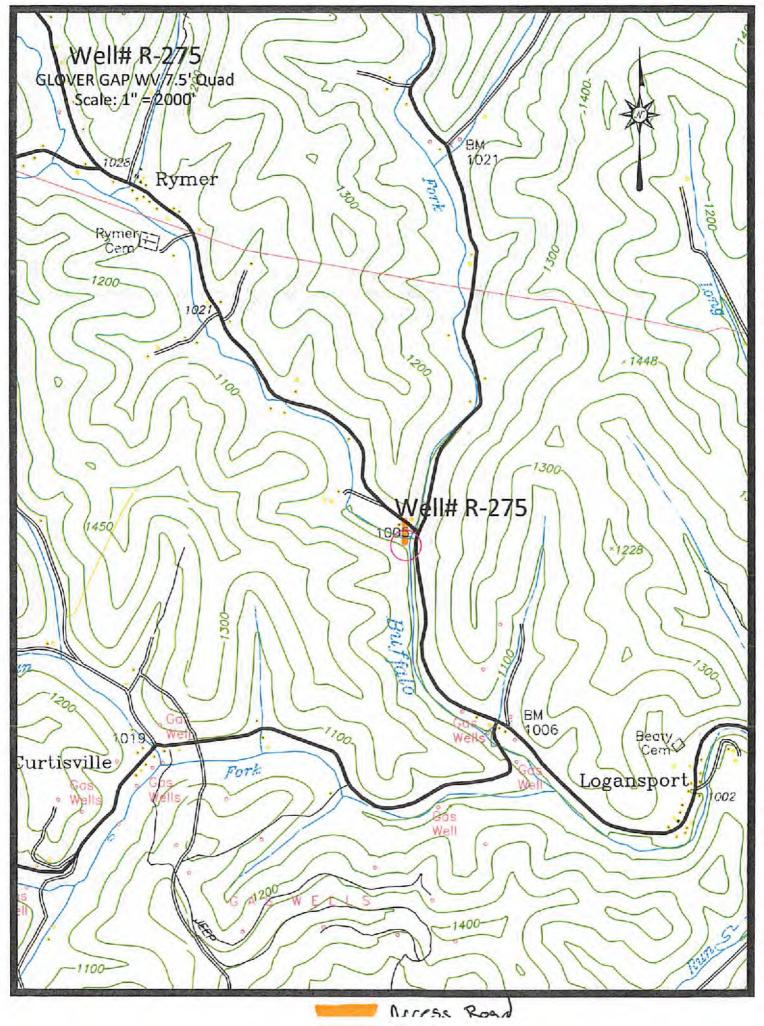
Signature:

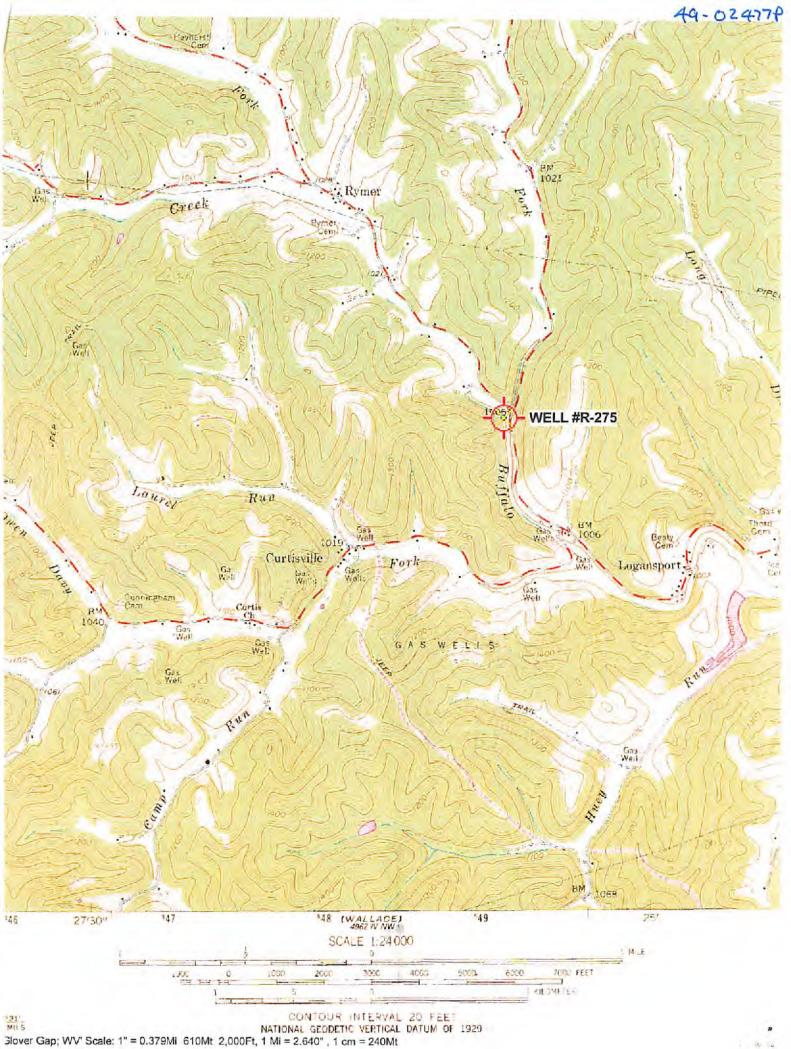
Date:

49-024770



# 49-02477 P





49-02477P

<b>WW-7</b>	
8-30-06	



West Virg	ginia Department of Office of Oil	and Gas	
	WELL LOCATION	N FORM: (	GPS
API:4	7-049-02477	WELL N	o.:R-275
FARM NAME:	P.G. WEST / S.C	C. THORM	IE
RESPONSIBLE	PARTY NAME: CONSO	LIDATION	COAL COMPANY
COUNTY:	MARION	DISTRICT:	
QUADRANGLE	GLOVER GAP	WV 7.5'	
SURFACE OWN	NER: S.C. & JENNIE TH	ORNE (c/o P	ATTY STURM) et al
ROYALTY OW	NER:		
UTM GPS NOR	тнілд: 4,375,541	m	(1001)
UTM GPS EAST	TING: 549,229 m	GPS ELE	(1001') VATION: 305 m

The Responsible Party named above has chosen to submit GPS coordinates in lieu of preparing a new well location plat for a plugging permit or assigned API number on the above well. The Office of Oil and Gas will not accept GPS coordinates that do not meet the following requirements:

- Datum: NAD 1983, Zone: 17 North, Coordinate Units: meters, Altitude: height above mean sea level (MSL) – meters.
- 2. Accuracy to Datum 3.05 meters
- 3. Data Collection Method:

Survey grade GPS	Office of Oil and Gas	
	Real-Time Differential X	APR 1 2 2018
Mapping Grade GPS _	: Post Processed Differential	W\/ Department of Environmental Protection
	Real-Time Differential	

4. Letter size copy of the topography map showing the well location. I the undersigned, hereby certify this data is correct to the best of my knowledge and belief and shows all the information required by law and the regulations issued and prescribed by the Office of Oil and Gas.

Signature

Professional Surveyor

MARCH 9, 2018

RECEIVED

Date

